

River Connectivity is Crucial for Safeguarding Biodiversity but May be Socially Overlooked. Insights From Spanish University Students

Elena Arboleya^{1†}, Sara Fernández^{2†}, Laura Clusa², Eduardo Dopico¹ and Eva Garcia-Vazquez^{2*}

¹Department of Education Sciences, University of Oviedo, Oviedo, Spain, ²Department of Functional Biology, University of Oviedo, Oviedo, Spain

OPEN ACCESS

Edited by:

Orsolya Valkó, Centre for Ecological Research, Hungarian Academy of Science, Hungary

Reviewed by:

Marylise Cottet, UMR5600 Environnement, Ville, Societe, France Andres Garcia, National Autonomous University of Mexico, Mexico

*Correspondence:

Eva Garcia-Vazquez egv@uniovi.es

[†]These authors have contributed equally to this work and share first authorship

Specialty section:

This article was submitted to Conservation and Restoration Ecology, a section of the journal Frontiers in Environmental Science

Received: 18 December 2020 Accepted: 10 June 2021 Published: 22 June 2021

Citation:

Arboleya E, Fernández S, Clusa L,
Dopico E and Garcia-Vazquez E (2021)
River Connectivity is Crucial for
Safeguarding Biodiversity but May be
Socially Overlooked. Insights From
Spanish University Students.
Front. Environ. Sci. 9:643820.
doi: 10.3389/fenvs.2021.643820

The social value of natural aquatic ecosystems is very important to set management priorities. River connectivity is essential for the conservation of freshwater ecosystems because barriers alter both abiotic conditions and the biotic communities, compromising biodiversity; however, the appreciation of this river feature has been insufficiently considered in socio-environmental studies that are mainly focused on the acceptance of new dams. Here we used a willingness to pay approach to estimate the value of connectivity, native species, fish diversity (measured as functional diversity or as species richness), fish abundance and environmental quality in three groups of students of different educational background in Asturias (NW of Spain). As in other studies where they are more sensitive to environmental issues, educational sciences students would pay more to conserve and improve river conditions than students of other disciplines. Connectivity was the least valued river feature by students of educational and natural sciences, and the third (before biodiversity and fish abundance) by engineering students. We measured the same features on lowland reaches of four coastal rivers in the Bay of Biscay, and applied declared will amounts to model their appreciation. Differences between the river ranks obtained from functional diversity (that changes with non-native species) and species richness, and small differences between students of different disciplines in the gap between most and least preferred rivers arise from the model. This indicates the importance to involve diverse stakeholder sectors in decisions about rivers. The importance of river connectivity in the conservation of local biodiversity should be explained to general public, perhaps through environmental campaigns.

Keywords: fish diversity, fish abundance, willingness to pay, river connectivity, exotic species, public awareness 3

INTRODUCTION

Rivers are dramatically transformed to obtain energy and water supply for drinking and industrial uses (Malmqvist and Rundle, 2002). The construction of dams and reservoirs is necessary to exploit river resources. One of the main consequences of these infrastructures is that rivers' connectivity, an essential feature in streams and population ecology (Jansson et al., 2007), is interrupted. Connectivity disruption affects not only physical-chemical components in rivers (e.g., Leibowitz et al., 2018), but

1

also community composition and diversity patterns (Altermatt et al., 2013). One of the most documented effects of river barriers is the obstruction of upstream access for many valued migratory fish species. European species such as the Atlantic salmon (Salmo salar), brown trout (Salmo trutta), European eel (Anguilla anguilla) and lamprey (Petromyzon marinus) have been threatened, especially upstream impassable dams where most populations have become extinct (e.g. Garcia de Leaniz, 2008; Holmquist et al., 2008; Limburg and Waldman 2009). Most studies about the impact of river fragmentation are focused on big impassable barriers (e.g. Winfield, 2016; Buddendorf et al., 2019), but small barriers, often not inventoried (Garcia de Leaniz et al., 2019), are important for many species. For example, the life cycles of benthic invertebrates and amphibians that use the river water in larval stages can be altered by small barriers that are otherwise passable for bigger species (Clauzel et al., 2015; Branco et al., 2017).

Su et al. (2021) identify river fragmentation and introduction of non-native species as the main drivers of biodiversity changes, especially functional diversity in temperate rivers whose fish biodiversity has changed the most. These two drivers, fragmentation and non-native species, are interrelated. In addition to the loss of upstream habitat, river wildlife is also impacted by flow alteration and abnormal sedimentation patterns both inside the reservoirs and downstream, significantly deteriorating water quality (e.g. Fernandez et al., 2019), and facilitating the establishment of exotic and invasive species (Clavero et al., 2004; Johnson et al., 2008; Santos et al., 2017). For this, large reservoirs created by big dams are considered to be reservoirs of exotics (Letnic et al., 2014; Santos et al., 2017). Moreover, since native biodiversity protects against biological invasions (Kennedy et al., 2002), when barriers impede the passage of species and make native biodiversity decrease, exotic species may find empty niches and get established in the sectors affected. Exotic species are a menace for native biodiversity as competitors for habitat and food resources, reducing their habitat and forcing them to move upstream (e.g. Milardi et al., 2018). Lowland areas of fragmented rivers are of great concern, since fish communities tend to be there taxonomically homogenized, with native species not contributing much to diversity (Gavioli et al., 2019).

The impacts caused by the fragmentation of rivers underline the importance of restoring rivers' connectivity. To incorporate connectivity restoration in conservation programs, it is crucial to improve societal awareness about the importance of maintaining continuous rivers (Couvet et al., 2008). However, so far studies have been focused on the public acceptance of new dams and other river infrastructures in relation with energy and water supply (Cohen et al., 2014; Boyé and De Vivo, 2016; Kellner, 2019; Schulz et al., 2019), rather than on the consideration of connectivity. Reservoirs provide hydroelectric power, reducing the dependence from fossil oils, and provide water supply and recreation that are important services for the population and increase their public acceptance (Arabatzis and Myronidis, 2011). Contrasting attitudes toward dams can be briefly described as economically (favorable to dams) or ecologically (opposed to dams) oriented views of water policies (Schulz et al., 2019). These

authors found that those who hold more ecological and cultural values prefer to keep some rivers free of dams.

Here we will explore attitudes towards river connectivity based on people's willingness to pay for it. In an effort to increase the public appreciation of nature, two decades ago Costanza et al. (1997) estimated the total value of ecosystem services (ES) in 33.3 trillion (10¹²) \$US/year. In a further revision, Costanza et al. (2014) found water ecosystem services to be three times higher. Attempts to assign a value to water ecosystem services have followed diverse approaches often considering both ecological knowledge and socioeconomic issues (Hackbart et al., 2017). A method of economic quantification of a natural good is based on the willingness of the users to pay for it, or willingness-to-pay (WTP). This method has been applied in different assessments (e.g. Moreno-Sanchez et al., 2012; Nicosia et al., 2014; Siew et al., 2015; Resende et al., 2017). It has been demonstrated that putting an economic value to ecosystem services serves to support the conservation of certain areas (Resende et al., 2017).

On the other hand, there are differences among users for the appreciation of ecosystem services. For example, owners of recreational houses will pay more for improved water services than smallholder peasants in Colombia (Moreno-Sanchez et al., 2012); high-income visitors will pay more for the conservation of wetlands in Malaysia than visitors of low income (Siew et al., 2015); young females are significantly more willing to pay for restoration of a degraded coastal watershed of New Jersey than old males (Nicosia et al., 2014). Thus heterogeneity of users has to be taken into account when using WTP to estimate the social appreciation of ES. This issue has been much studied in university students. Environmental attitudes differ among students of different disciplines. For example, students from business courses have limited awareness about environmental issues (Cezarino et al., 2018); agriculture students obtain higher scores in pro-environmental attitudes than psychology students (Biasutti and Frate, 2017), and those of natural sciences like Zoology have more positive attitude towards sustainability than those of health sciences like Human Nutrition (Shephard et al., 2015). Research often focused on students of educational sciences and pre-service teachers because they will teach environmental values to future generations (e.g. Tuncer et al., 2009; Kukkonen et al., 2018). Tuncer et al. (2009) found that, despite relatively low environmental knowledge, preservice teachers (students in formation to be school teachers) have positive attitudes towards the environment and high concern about environmental problems. Kukkonen et al. (2018) found that students from educational sciences would support sustainable actions in a larger extent than students from other disciplines like engineering.

A tool widely used to support water resource management decision-making is modeling (e.g. Black et al., 2014). The variety of models used in water management is enormous. They may be built around scenarios—predicted states representing alternative conditions under different assumptions (Mahmoud et al., 2009). Many models integrate biophysical information of hydrological systems and stakeholders' points of view, like those of farmers and managers in CATCHSCAPE model in Thailand (Becu et al., 2003). Opinions of stakeholders have been taken into account to

validate models of water demand in Australia (Sarker and Gato-Trinidad, 2017), to choose modeled management options to adapt to climate change in South Europe (Verkerk et al., 2017), or to plan mitigation actions under different scenarios of land use changes in a river of Philippines (Kumar et al., 2020). In Switzerland, expert-based modeling combined with user preferences (determined from user surveys) has been used to map recreation suitability of watercourses (Rabe et al., 2018). Here we will combine biophysical characteristics of rivers evaluated by experts with preferences of potential users in a simple model to explore river conservation priorities.

The main objectives of this study were: 1) To estimate the

public value of different elements of river ecosystems, including

connectivity; and 2) To model conservation priorities based on public values, applying the estimated relative WTP to objective river features. We focused on lower reaches that are the most affected by river fragmentation (Gavioli et al., 2019), and asked university students of different backgrounds (including students of educational sciences that will influence the environmental values of future generations) for the monetary quantities they would pay to improve five river features that provide important river services. Two river services are related to the habitat and overall environmental quality (river connectivity and habitat quality) and three related to the fish community (quantity of fish, number of native fish species and total fish diversity). We focused on fish because fish fauna is highly appreciated in Europe (e.g. Kochalski et al., 2019). Regarding river habitat, barriers disrupt the connectivity for fish, canoeing and kayaking, but environmental quality is not only aesthetic but is important for ecosystem health and determines ecosystem services related to watering, bathing and other uses. We expected that students would pay more to improve habitat quality than river connectivity (Hypothesis 1). The study region was Asturias (North Spain), where main public uses of lowland river zones are sport fishing (principally of salmonids) and recreational activities like canoeing, kayaking and other sports. Strict ban periods and quotas of sport catch are determined each year, based on population size of fishable species (see the normative for 2021 in the Official Bulletin of Asturias Principality https://sede.asturias.es/bopa/2020/10/29/2020-08730.pdf). Therefore we expected that students will prefer to pay for more fish in the river and native species than to pay for general fish diversity (Hypothesis 2). From the expectations in hypotheses 1 and 2, the least polluted river that contains more fish will be the most appreciated thus prioritized for conservation (Hypothesis 3).

The value that people give to ecosystem services may depend on their educational background, and students of educational sciences have generally a high environmental sensitivity (Tuncer et al., 2009; Kukkonen et al., 2018). Since ecologically oriented people prefer connected rivers (Schulz et al., 2019), we expected that students of educational sciences give more value to all ecosystem services, in general, than students of other disciplines (Hypothesis 4).

MATERIALS AND METHODS

Ethics Statement

Volunteers agreed to participate in the study and signed the informed consent for the use of their answers in research. The study was approved by the competent Ethics Committee of Asturias Principality with the permits of reference number 99/16 for the ecological analysis and 101/16 for the social study.

Willingness-to-Pay Survey Willingness-to-Pay Questionnaire

The five river features considered were introduced in a simple WTP questionnaire addressed to non-specialists, thus avoiding too technical words like population size or river connectivity. The questions were:

How many euros, up to 100, would you allow to be added to your annual taxes (or donate annually if you are not a tax-payer) for each of the following actions?

- 1) Build migration passages to facilitate fish movements along the river (= river connectivity).
- 2) Conserve native fish (= number of native species)
- 3) Enhance fish populations for angling (for example with stocking = supportive breeding) (= population size)
- 4) Conserve all fish species in the river (= fish diversity)
- 5) Improve river environment (like restoring damaged areas) (= habitat quality).

The questionnaire was previously validated by a group of 20 experts in the subject: PhD students in Environmental Sciences and Biology participating in a workshop about river connectivity. The content reliability was assessed asking them if the questions were relevant for the research purpose. The Lawshe test was employed to assess content validity ratio (CVR) from the following formula:

$$CVR = [(ne - N) - N/2]$$
 (1)

where ne was the number of experts that answered "yes, relevant", and N = total number of experts.

Survey Procedure

The validated questionnaire was submitted, in writing and in Spanish language, to students of different disciplines in the University of Oviedo (Asturias, Spain). Disciplines were: educational sciences (Degree in Pedagogy with total number of students N=363), natural sciences (Degree in Biology N=480), engineering (Forestry & Environmental Engineering N=121). The total number of students in each degree can be consulted in the Transparency Portal of the University of Oviedo (https://transparencia.uniovi.es/informacion-academica, accessed in March 2021). We aimed at reaching approx. 20% of the students in each degree. Groups of students were chosen as it follows: after consulting Faculty Boards, teachers/instructors were randomly selected from the staff, contacted, and asked to allow a time for this research in one (or several of the same course, in case

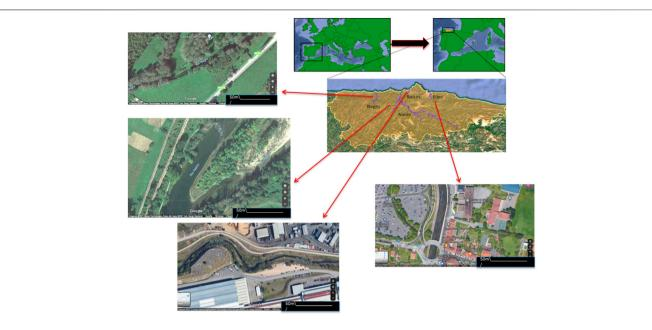


FIGURE 1 | Map showing the studied rivers. Arrows show screenshots on river lowlands; bottom bars at right in each image represent 50 m (source: Google Maps, Google ©2021).

of small class groups) of their regular classes. The date of the survey was May 2019.

Before distributing the questionnaire a brief presentation was given about the rivers in the region, with the visual support of a few pictures of pristine rivers of Asturias (southwest Bay of Biscay, North Iberia): well preserved habitat with surrounding vegetation, clean transparent water permitting the view of natural gravel, boulders and rocks in the bottom, different river fish including Atlantic salmon, brown trout and European eel. Students were informed about the objective of the study, to know their opinion about actions aimed at river conservation.

Samples were: Degree in Pedagogy, n = 60; Degree in Biology, n = 98; Engineering (within an intensive program of Aquatic Engineering), n = 28. Mean age was 20.4 (SD 3.2) and gender ratio 69.8% females, 29.6% males, 0.6% non-binary. Students were told the answers were anonymous and confidentiality was respected.

Prioritization Model Development Watershed Case Studies

The case studies were four coastal rivers located in Asturias. This region is characterized by a temperate Atlantic climate and an ecosystem of caduceus forests in systems of valleys and mountains up to 2,900 m over sea level. The rivers studied were, from east to west, River Piles (16 km length), River Raíces (15 km), River Nalón (140 km) and River Negro (20 km) (**Figure 1**). The river area considered in this study was the lower reach: the last 10 km upstream from the river mouth, except in River Nalón, where it was 15 km because electrofishing was not possible closer to the coast due to high depth and water flow.

Typical uses of these rivers include water and energy supply, sport fishing (angling), canoeing and other recreational activities.

In the lower reach of the rivers, where the study took place, predominant uses are sport fishing, principally of salmonids, and recreational activities like canoeing, bath, bird watching and others

Native species like Atlantic salmon, highly appreciated for sport fishing, have declined in Asturias due to climate change and habitat loss caused by damming (e.g. Valiente et al., 2011; Juanes et al., 2012). Sport catch quota are set every year after assessment of population sizes (see Alvarez et al., 2010). Following legal regulation, in Asturias only native species can be fished (Spanish Law 6/202 of 18 of June on the protection of aquatic ecosystems and fishing regulation in continental waters, available online at https://www.boe.es/eli/es-as/l/2002/06/18/6/dof/spa/pdf, accessed in November 2020).

River Features and Ecosystem Services Native Fish Species, Fish Abundance, Fish Diversity

The fish abundance and the number of autochthonous species were taken from the last official inventory of Asturias region that was published in 2014 (De la Hoz, 2014). In addition, new fish surveys were conducted in 2016 and 2017 to check if new species appeared in the rivers since 2014. Standard electrofishing procedure approved by the Spanish Ministry of Agriculture, Fisheries and Environment to implement the EU Water Framework Directive 2000/60/CE was employed: Protocol ML-R-FI-2015 (NIPO: 280-15-122-6). Surveys were carried out by Taxus S.L., a company authorized to conduct aquatic biodiversity surveys in the Principality of Asturias that performs official fish inventories using the named protocol. Fish abundance index was estimated for each river dividing the total of fish caught by electrofishing in the lower reach of each river by the number of fish of the river with higher abundance.

In the study region fishing depends on the abundance of native fish, thus the abundance and the number of native species characterize this ES while the total fish diversity does not necessarily. Rivers were ranked 1-4 (1 worst, 4 best) for each of these features (fish abundance, number of native species, fish diversity). Two independent measures of fish diversity were considered: species richness (= total number of species), and functional diversity. Functional diversity was measured from Shannon index calculated on the number of species in each functional group (herbivores, omnivores, carnivores). Diet of the fish species was consulted from FishBase (Froese and Pauly, 2021) and relevant literature. The native or exotic status of the fish species was determined as in Clusa et al. (2018).

Habitat Quality and Connectivity

The habitat quality was assessed taking into account the following factors: bank vegetation coverage and river canopy (in % of riverbed or river surface covered by vegetation or shaded; the higher the better); artificial riverbed (in % of river bottom; the lower the better); visible level of pollution, in terms of the number of visible sewage/industrial discharges in the river sector examined (the fewer the better). Rivers were ranked 1–4 for each factor, being 1 the worst and 4 the best. Rank scores were summed and the final river rank for habitat quality was allocated from that sum.

Connectivity was assessed from the number of river barriers occurring in the lower reach considered. River barriers occurring in the last 10 km of the river, including the estuary, were counted using Google Earth. The barriers were categorized as <1 m, 1-10 m, >10 m high. The rivers were ranked from the number of river barriers (1 for the river with most and 4 for that with least barriers, considering barrier height as 1, 2, and 3 points for <1 m, 1-10 m and >10 m high barriers, respectively, summing the points and inverting the order in the rank).

Conservation Prioritization From Willingness-to-Pay Results

For application of the WTP results to the rivers considered in this model, we combined the results of the field study with students' declared WTP to model river appreciation by each group. The departure point was the rank scores of each river obtained from field surveys and published fish inventories. They were multiplied to obtain the final value because biotic and abiotic features are interrelated: improving the quality of the environment can increase fish populations or their diversity. This measure was the basis to build the WTP model. Then the five river features (separately with each of the two different measures of fish diversity) were ranked based on relative preference for each group of students. For this, the most valued feature (that with the highest mean will amount) was scored 1 (100%), then the mean will amount of the other features was divided by the will amount of the preferred one thus the scores were proportional to the preferred one. These were the preference coefficients of each group of students.

Rivers were then scored in the model multiplying the direct rank scores of the population features by the preference coefficient assigned to them by a group of students. We did the same for the three groups of students. Corrected rank scores for the five features were multiplied to obtain the value assigned by each group of students to a river.

Statistical Analysis

Differences among groups for will amount means were tested using two-way ANOVA after checking normality of dataset distributions was checked using Shapiro-Wilk test and homoscedasticity with Breusch-Pagan tests. *Post-hoc* pairwise t-tests were carried out when the global comparison was significant. Pearson's r was used to estimate the correlation between the number of barriers in the river sectors examined and exotic fish.

p < 0.05 significance level was employed. Statistical analyses were performed using PAST software (Hammer et al., 2001).

RESULTS

Willingness to Pay for River Features

The results of the questionnaire revealed differences amongst the groups of participants and the type of interventions in the WTP for river improvements. Social sciences students valued higher all the interventions proposed than the students of natural sciences and those specializing in aquatic engineering. The declared amount that would be paid to enhance all the river features together (sum of the will amounts for the five ES) was in average 263.5 (SD 137.5), 94.3 (SD 68.7), and 139.8 (SD 148.6) €/year for educational sciences, natural sciences and engineering students, respectively. The difference between them was highly significant (ANOVA with F (2,183) = 45.32, p < 0.001). Post-hoc t-test showed that the students of engineering and natural sciences did not differ significantly from each other (t = 1.57 with p = 0.126), thus the difference was due to the students of educational sciences that declared to be willing to pay higher for improving all the considered river features than the students of other backgrounds (t = 8.88 and t = 3.83, both with p < 0.001, for the differencesbetween educational sciences and natural sciences and engineering respectively).

Each group of students had different preferences regarding the improvement of river features. The three groups valued environmental quality the most. Second in the list was the total number of fish species for educational and natural sciences students, and native species for those of aquatic engineering (**Figure 2**). Connectivity was the least appreciated ES for the educational and natural sciences, while it was the third for aquatic engineering students, before fish diversity and fish abundance. The observed differences between groups of students were statistically significant (**Table 1**) with F (2, 915) = 169.1, p < 0.001. The differences among river features were statistically different too (F (4, 915) = 8.1, p < 0.001). The interaction was marginally significant ($p \approx 0.05$), according to different order of preferences in the different groups of students.

In post-hoc tests (t-values not shown), for engineering students created two overlapping groups of river features where only environmental quality and fish diversity were significantly different (**Figure 3**), that is, the most and least

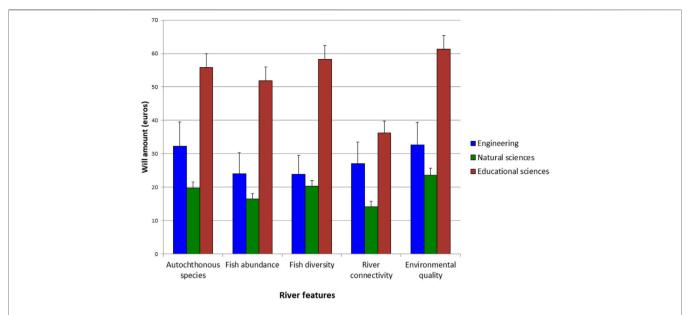



FIGURE 2 | Willingness to pay for conservation of river ecosystem services. Data are presented as the mean number of euros (vertical bars for standard deviation) each group of participants would accept as an increase in their annual taxes for an intervention in river ecosystems.

TABLE 1 | Two-way ANOVA showing the weight of student's background and the river feature in the willingness to pay for river ecosystem improvement.

Factor	Sum of squares	d.f	Mean square	F	Р
Student background	214,966	2	107,483	169.1	3.23×10^{-63}
River feature	20,731.2	4	5,182.81	8.15	1.84×10^{-6}
Interaction	9,749.69	8	1,218.71	1.92	0.05
Within	581,622	915	635.653		
Total	8.27 × 10 ⁵	929			



underlined.

TABLE 2 | River features. Connectivity measured from the number of barriers. Rank scores of river features.

	Piles	Raices	Nalón	Negro
Number of barriers				
>10 m	0	0	0	0
Between 1 and 10 m	1	1	3	0
<1 m	3	2	10	1
Connectivity rank	2	3	1	4

Connectivity is clearly different in the lowlands of the four rivers. The four rivers have different number of barriers of different height (**Table 2**). River Nalón and River Negro record respectively the highest (three medium and ten lowhead) and the lowest (one low-head) number of barriers. For the environmental status, River Negro has the highest water quality cleanest and is the best preserved while River Piles is

TABLE 3 | River features. Environmental quality, including canopy, pollution, artificial riverbed, bank vegetation coverage. Rank scores of river features.

% River canopy	2% (1)	60% (3)	5% (2)	90% (4)	
River pollution	Agriculture, urban (3)	Industrial, urban (1)	Mining (2)	Agriculture (4)	
Artificial riverbed	90% (1)	60% (2)	5% (3.5)	5% (3.5)	
Bank vegetation	5% (1)	100% (3.5)	100% (3.5)	70% (2)	
Environmental quality	1	2	3	4	

TABLE 4 River features. Fish species inventoried in the four rivers and their trophic level, relative fish abundance, fish diversity as number of species, and % of exotic fish species. Rank scores of river features are given in bold italics.

Species	Piles	Raices	Nalón	Negro		
Common name	Scientific name	Trophic level				
European eel	Anguilla	3.6 (±0.3) C	X	X	X	X
Atlantic salmon	Salmo salar	4.5 (±0.3) C	0	0	X	(X)
Goldfish	Carassius auratus *	2.0 (±0.0) H	X	0	0	0
European sea bass	Dicentrarchus labrax	3.5 (±0.5) C	X	0	X	X
Iberian gudgeon	Gobio lozanoi *	3.2 (±0.44) O	0	0	X	0
Flathead grey mullet	Mugil cephalus	2.5 (±0.17) H	X	X	X	X
Adour minnow	Phoxinus bigerri *	3.2 (±0.4) O	X	X	Χ	X
Flounder	Platichthys flesus	3.3 (±0.2) C	X	0	0	0
Brown trout	Salmo trutta	3.4 (±0.1) C	X	X	Χ	X
Iberian chub	Squalius carolitertii *	3.4 (±0.38) O	0	0	Χ	0
	Relative fish abundance	0.13	0.16	1	0.28	
	% Exotic species	0.29	0.25	0.375	0.2	
	Shannon's functional diversity	0.956	1.04	0.974	0.868	
	Fish abundance rank	1	2	4	3	
	Native fish rank	3.5	1	3.5	2	
	Functional diversity rank	2	4	3	1	
	Species richness rank	3	1	4	2	

C, carnivore; H, herbivore; O, omnivore; X present, 0 absent, (X) occasional, *non-native species

valued features. For natural sciences students three groups of features not different from each other were found in the post-hoc analysis; from this grouping, environmental quality was significantly more valued than fish abundance and connectivity. Finally, for educational sciences students significant difference in will amount occurred between the least valued connectivity and the rest of river features that were grouped together (**Figure 3**).

River Features Characterization and Prioritization Model Developed

The four rivers studied were clearly different for the fish species held and the environmental features considered (Table 2).

the worst regarding vegetation and artificiality, although not for pollution (Table 3).

In total ten species were inventoried from these rivers (**Table 4**). Two native marine species enter occasionally the estuaries and lower river reaches: European sea bass (*Dicentrarchus labrax*) and grey mullet (*Mugil cephalus*). Four diadromous species very appreciated in fisheries are European eel Anguilla anguilla, flounder Platichthys flexus, brown trout Salmo trutta and Atlantic salmon Salmo salar, the last one established only in River Nalon. A few individuals may enter occasionally River Negro but do not breed there, thus that river has not Atlantic salmon population. Finally, the exotic goldfish Carassius auratus, Iberian gudgeon Gobio lozanoi, Adour minnow Phoxinus bigerri and Iberian chub Squalius carolitertii also

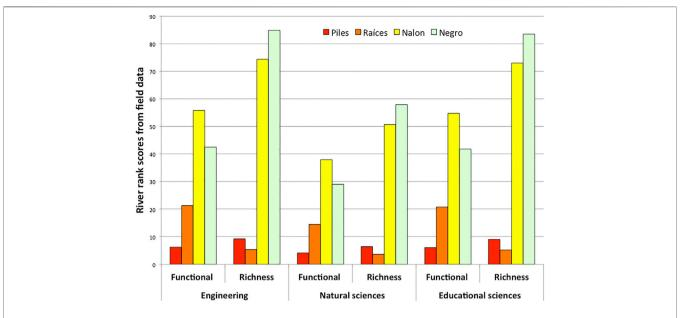


FIGURE 4 | Relative value of the four rivers analyzed in the model, estimated from the features considered. Products of multiplication of the ranks allocated to river features, weighted by the preference coefficients calculated from students' willingness to pay. Two values are given for each river, using functional diversity "Functional" (influenced by non-native species) or species richness "Richness" as estimators of fish diversity. The other features are the same in the two estimated values of each river: connectivity, environmental quality, fish abundance, and number of native fish species.

occur in these rivers. Adour minnow happens in all of them while Iberian chub is found in River Nalon only (**Table 4**).

In **Table 4** we can see that Rivers Nalon and Piles have the same number of native species (5), River Negro 4 and River Raices 3 (Nalon = Piles > Negro > Raices). For fish abundance the lowest corresponds to River Piles according to fish inventories (Nalon > Negro > Raices > Piles), The different measures of fish diversity provide different river ranks in this study (**Table 4**). Species richness is highest in the largest River Nalon and lowest in River Raices (Nalon > Piles > Negro > Raices). The highest proportion of exotic species occurs in River Nalon and the lowest in River Negro. The proportion of non-native species is significantly and positively correlated with the number of barriers (see **Table 2**) (r = 0.959, 2 days. f., p = 0.04 < 0.05). Functional diversity, affected by non-native species in temperate rivers (Su et al., 2021), exhibits the following pattern: Raices > Nalon > Piles > Negro (**Table 4**).

From the product of the multiplication of ranks of the five features considered, the order of conservation status (basis of the model) would be Nalon > Negro >> Raices > Piles (Supplementary Table S1) using functional diversity to measure fish diversity. The order is Negro > Nalon >> Piles > Raices when species richness is employed.

From the monetary values assigned to river features by student groups and the scores of the different features from field data, the prioritization of the four rivers for conservation would be similar but not identical for the three groups of students (**Figure 4**). The calculations step by step are presented in **Supplementary Table S1**. The three groups of students gave the same order of river preference as the order of river conservation status estimated from field data. The preferences of engineering and educational sciences students would create a very similar ranking of the four

rivers using any of the two estimates of fish diversity, with more pronounced gaps between the two most and the two least preferred rivers in comparison with the gaps that appear in the valuation of natural sciences students (**Figure 4**). For example, using functional diversity to estimate diversity the valuation made by engineering and social sciences students was Nalon > Negro >> Raices > Piles, while for the valuation of natural sciences students it was Nalon > Negro > Raices > Piles (**Figure 4**). Estimating diversity from species richness the river total rank based on engineering and social sciences students' valuation was Negro > Nalon >>> Piles > Raices. The gap between River Nalon and River Piles was much smaller using natural sciences students' valuation. This model suggests that river priorities for conservation or improvement actions would be different depending on the diversity measures employed and the group consulted.

DISCUSSION

The results of this study supported the expectation of a higher appreciation for environmental quality than connectivity (Hypothesis 1). Participants valued environmental quality the most, demonstrating that they are conscious of the importance of its conservation for providing a variety of ES. In contrast, river fragmentation was the least valued of the five river features considered, except for the group of engineering students who are expected being more aware of the impacts of large infrastructures. Although the negative impacts of dams and reservoirs, such as biodiversity changes, water quality reductions, sedimentation increase (Malmqvist and Rundle, 2002) are widely described, the river changes caused by them seemed to be overlooked in

our study. Connectivity is very important for maintaining a good quality of river ecosystems (Crook et al., 2015), but surely this is not sufficiently known by the wide public. Interestingly, although there are many public views opposed to new damming (e.g. Kirchherr et al., 2016; Schulz et al., 2019), there are also voices against dam demolition even when they are obsolete (Lejon et al., 2009), when they have cultural and historical values. Our results would suggest that spending public money to recover connectivity should be better accepted if the consequences of river fragmentation were better explained to the population.

Despite its importance for sport fishing, fish abundance was not preferred over native species and fish diversity, thus Hypothesis 2 cannot be accepted from our data. Instead it was one of the least valued features. Perhaps students are not aware of sport fishing regulations, recreational fishing being commonly practiced by more aged sectors in Spain (Gordoa et al., 2019).

Hypothesis 4 about the differences between students' willingness to pay for the improvement of river ecological status according to their background was fully supported from our results. According to expectations (Kukkonen et al., 2018), students of educational sciences were those who would pay the most for improving river ecological status in terms of all the considered aspects. This is confirmed by the different importance attributed to fish diversity. It was the second valued feature for natural sciences and educational sciences students, being the least valued for engineering students. This suggests that some students would be aware of the importance of biodiversity, at least those more informed about it from their background (natural sciences) or awareness about sustainability issues (educational sciences).

Hypothesis 3 was as well supported from our model results. Indeed the two rivers in a better ecological status and with more fish ranked higher than the other two, whatever preference coefficient was applied (i.e. engineering vs. natural sciences vs. educational sciences student preferences). However, there was a small difference in the gap between the two most and the two least valued rivers, which was smaller for natural sciences students than for students of the other disciplines. This difference at such small scale is interesting and supports the idea that participatory processes involving multiple sectors are determinant in the public acceptance of interventions in rivers (Kellner, 2019). Our result illustrates the importance of involving different populations sectors when making environmental decisions about river uses.

On the other hand, we observed a clear difference in river conservation status when applying coefficients according to different measures of fish diversity. Using species richness the first priority would be River Negro and the last River Raices, not River Nalon and River Piles respectively like when we used functional diversity. The latter diversity measure is highly influenced by non-native species (Su et al., 2021), which varying between rivers could explain the different river ranks obtained. Different diversity measures (taxonomic, phylogenetic, functional) are changing differentially with the introduction of non-native species in temperate rivers, as seen at a global scale (Su et al., 2021), and we have seen here such differences at small scale with only four rivers.

The model applied in this study has some limits. The first limit is reduced number of rivers employed in the case study that,

although being enough to see clear differences in conservation status, impedes a deeper data analysis. Another is the equal treatment given to the five biophysical river features measured in the evaluation of conservation status that is the basis of our WTP model. Actually we could have chosen other features that provide-or threaten- ES, like invasive invertebrate species or degree of urbanization of riverine areas, and could give differential values to each feature. However, it is difficult to assign an objective value to a river feature because it may depend on the circumstances, and on the perspective of the expert or stakeholder. In a very poor region where fishing resources are essential for protein supply, like some African countries (e.g. Golden et al., 2016), fish abundance would be an objective priority if the population wellbeing counts. In rivers where biodiversity is severely depleted by damming or pollution, these features would be more important than the amount of native fish; and so on. Different coefficients could be given to river features depending on the particular case.

Another limit is a possible sampling bias due to the sample composition (students), that might be not representative of all the river users. In Spain few studies reported profiles of users of water and watershed resources. In these studies, the majority of users are studying or have studied at the University: from more than 50% of users of Mar Menor watershed (Mediterranean basin; Velasco et al., 2018) and Valencian beaches (Cabezas-Rabadán et al., 2019), up to 80.8% of water users participating in a study in NW Spain (Andrade et al., 2021). Thus current university students like those included in our study, although not fully representative of all the users of water resources, would be-at least in the futurethe majority of water users in Spain. Finally, another bias of our study could be due to the introduction of the study, where different photos of pristine rivers and their natural biota were presented. Our intention showing these pictures was to elicit the issue of conservation status based on multiple aspects, not only lack of pollution but also to recall the rich biodiversity and the water flowing free. However we did not show any picture of a river transformed by human uses (polluted, dammed, devoid of natural vegetation), thus respondents had no recent images of modified rivers. This may have influenced their perceptions and values.

Despite methodological limits of our model, the results suggesting that environmental quality is a priority for (potential) river users could be used for management. For example, knowing that clean rivers are publicly demanded, managers would make more efforts to control pollution. Indeed the results of this small survey and simple model cannot replace participatory approaches in environmental actions for river conservation, where stakeholders participate actively in the evaluation of different scenarios and the choice of mitigation or conservation options (e.g. Verkerk et al., 2017; Kumar et al., 2020).

Barriers transform the fish community in rivers and this has implications for conservation (Han et al., 2008; Horreo and Garcia-Vazquez, 2011; Nislow et al., 2011; Branco et al., 2017). In the four river lowlands examined here, the proportion of exotic fish species was significantly correlated with the number of barriers. At least in the rivers studied here, small barriers seem to affect fish diversity contributing to increase the exotics that

would in turn influence functional diversity (Su et al., 2021). River connectivity prevents the establishment of exotics in different ways. On one hand, dams and reservoirs act like reservoirs of exotics (Clavero et al., 2004; Letnic et al., 2014; Santos et al., 2017); on the other, the disturbance caused by barriers promotes the establishment of exotic species (Clavero et al., 2004), probably due to alterations in water flow and temperature (Dudgeon et al., 2006). Our results are in line with this. In contrast, native fish species would prefer more favorable habitat conditions in areas not affected by dams (Fernandez et al., 2018). Since the native biodiversity is crucial to avoid ecological invasions (Kennedy et al., 2002), perhaps its decrease in the river sectors altered by small barriers also contributes to the increase of exotics.

Other implications for conservation derived from this study are related to management. We know the importance of connectivity for biodiversity and the impacts that river barriers cause on the river communities; however, if our results were extrapolated to the general population, public appreciation of this precious ecological feature would be not very high in the studied region. We could expect low public demand for river connectivity restoration there, thus managers would not put connectivity first in the list of priorities. This is consistent with Magilligan et al. (2016) results showing that making river barriers passable is not a priority for restoration actions. Biodiversity valuation depends on cultural and ethical principles, but also on the education as we have seen here. The message should be passed to the general public, for connectivity restoration to be publicly demanded in river conservation programs. Outreach of scientific knowledge and public campaigns to raise environmental awareness about the rivers would be recommended.

DATA AVAILABILITY STATEMENT

The original contributions presented in the study are included in the article/**Supplementary Material**, further inquiries can be directed to the corresponding author.

REFERENCES

- Altermatt, F., Seymour, M., and Martinez, N. (2013). River Network Properties Shape α-diversity and Community Similarity Patterns of Aquatic Insect Communities across Major Drainage Basins. *J. Biogeogr.* 40, 2249–2260. doi:10.1111/jbi.12178
- Alvarez, J. J., Antón, A., Azpíroz, I., Caballero, P., Hervella, F., de la Hoz, J., et al. (2010). Atlas de los ríos salmoneros de la Península Ibérica. Iberian Peninsula Atlantic salmon rivers atlas. Guipúzcoa: Exolur SLL, 167. ISBN: 978-84-613-0245-0
- Andrade, E., Seoane, G., Vila-Tojo, S., Gómez-Román, C., and Sabucedo, J.-M. (2021). Psychological and Situational Variables Associated with Objective Knowledge on Water-Related Issues in a Northern Spanish City. *Ijerph* 18, 3213. doi:10.3390/ijerph18063213
- Arabatzis, G., and Myronidis, D. (2011). Contribution of SHP Stations to the Development of an Area and Their Social Acceptance. *Renew. Sust. Energ. Rev.* 15, 3909–3917. doi:10.1016/j.rser.2011.07.026
- Becu, N., Perez, P., Walker, A., Barreteau, O., and Page, C. L. (2003). Agent Based Simulation of a Small Catchment Water Management in Northern Thailand. *Ecol. Model.* 170, 319–331. doi:10.1016/s0304-3800(03) 00236-9

ETHICS STATEMENT

The studies involving human participants were reviewed and approved by the Ethics Committee of Asturias Principality. The patients/participants provided their written informed consent to participate in this study. The animal study was reviewed and approved by the Ethics Committee of Asturias Principality.

AUTHOR CONTRIBUTIONS

EG-V planned and directed the research. ED and EA conducted the social study. SF and LC carried out the part of natural sciences research. All the authors contributed to data analysis and article writing.

FUNDING

This study was funded from the European Union's Horizon 2020 Research and Innovation program under Grant Agreement No 689682 (project AMBER).

ACKNOWLEDGMENTS

Aida Dopico revised the English language. We are grateful to Barbara Belletti and two reviewers of Frontiers in Environmental Science for very valuable comments to improve the manuscript.

SUPPLEMENTARY MATERIAL

The Supplementary Material for this article can be found online at: https://www.frontiersin.org/articles/10.3389/fenvs.2021.643820/full#supplementary-material

- Biasutti, M., and Frate, S. (2017). A Validity and Reliability Study of the Attitudes toward Sustainable Development Scale. Environ. Edu. Res. 23, 214–230. doi:10.1080/13504622.2016.1146660
- Black, D. C., Wallbrink, P. J., and Jordan, P. W. (2014). Towards Best Practice Implementation and Application of Models for Analysis of Water Resources Management Scenarios. *Environ. Model. Softw.* 52, 136–148. doi:10.1016/j.envsoft.2013.10.023
- Boyé, H., and de Vivo, M. (2016). The Environmental and Social Acceptability of Dams. Field Actions Sci. Rep. 14. http://journals.openedition.org/factsreports/ 4055
- Branco, P., Amaral, S. D., Ferreira, M. T., and Santos, J. M. (2017). Do small Barriers Affect the Movement of Freshwater Fish by Increasing Residency? Sci. Total Environ. 581-582, 486–494. doi:10.1016/j.scitotenv.2016.12.156
- Buddendorf, W. B., Jackson, F. L., Malcolm, I. A., Millidine, K. J., Geris, J., Wilkinson, M. E., et al. (2019). Integration of Juvenile Habitat Quality and River Connectivity Models to Understand and Prioritise the Management of Barriers for Atlantic salmon Populations across Spatial Scales. Sci. Total Environ. 655, 557–566. doi:10.1016/j.scitotenv.2018.11.263
- Cabezas-Rabadán, C., Rodilla, M., Pardo-Pascual, J. E., and Herrera-Racionero, P. (2019). Assessing Users' Expectations and Perceptions on Different beach Types and the Need for Diverse Management Frameworks along the Western Mediterranean. Land Use Policy 81, 219–231. doi:10.1016/j.landusepol.2018.10.027

- Cezarino, L. O., Abdala, E. C., Soares, M. A., and Fernandes, V. D. C. (2018). Students' Knowledge of Sustainability Issues in Higher Education. *Lajmsd* 4 (1), 24–40. doi:10.1504/lajmsd.2018.091318
- Clauzel, C., Bannwarth, C., and Foltete, J.-C. (2015). Integrating Regional-Scale Connectivity in Habitat Restoration: An Application for Amphibian Conservation in Eastern France. J. Nat. Conservation 23, 98–107. doi:10.1016/j.jnc.2014.07.001
- Clavero, M., Blanco-Garrido, F., and Prenda, J. (2004). Fish Fauna in Iberian Mediterranean River Basins: Biodiversity, Introduced Species and Damming Impacts. Aquat. Conserv: Mar. Freshw. Ecosyst. 14, 575–585. doi:10.1002/ aqc.636
- Clusa, L., Miralles, L., Fernández, S., García-Vázquez, E., and Dopico, E. (2018).
 Public Knowledge of Alien Species: a Case Study on Aquatic Biodiversity in North Iberian Rivers. J. Nat. Conservation 42, 53–61. doi:10.1016/j.jnc.2018.01.001
- Cohen, J. J., Reichl, J., and Schmidthaler, M. (2014). Re-focussing Research Efforts on the Public Acceptance of Energy Infrastructure: A Critical Review. *Energy* 76, 4–9. doi:10.1016/j.energy.2013.12.056
- Costanza, R., d'Arge, R., De Groot, R., Farber, S., Grasso, M., Hannon, B., et al. (1997). The Value of the World's Ecosystem Services and Natural Capital. *Nature* 387, 253–260. doi:10.1038/387253a0
- Costanza, R., de Groot, R., Sutton, P., van der Ploeg, S., Anderson, S. J., Kubiszewski, I., et al. (2014). Changes in the Global Value of Ecosystem Services. Glob. Environ. Change 26, 152–158. doi:10.1016/ j.gloenvcha.2014.04.002
- Couvet, D., Jiguet, F., Julliard, R., Levrel, H., and Teyssedre, A. (2008). Enhancing Citizen Contributions to Biodiversity Science and Public Policy. *Interdiscip. Sci. Rev.* 33, 95–103. doi:10.1179/030801808x260031
- Crook, D. A., Lowe, W. H., Allendorf, F. W., Eros, T., Finn, D. S., Gillanders, B. M., et al. (2015). Human effects on ecological connectivity in aquatic ecosystems: Integrating scientific approaches to support management and mitigation. *Sci. Total Environ.* 534, 52–64. doi:10.1016/j.scitotenv.2015.04.034
- De La Hoz, J. (2014). Fauna piscicola del Principado de Asturias. Asturias, España: Consejeria de Medio Ambiente.
- de Leaniz, C. G., Berkhuysen, A., and Belletti, B. (2019). Beware Small Dams, They Can Do Damage, Too. *Nature* 570, 164. doi:10.1038/d41586-019-01826-y
- Dudgeon, D., Arthington, A. H., Gessner, M. O., Kawabata, Z.-I., Knowler, D. J., Lévêque, C., et al. (2006). Freshwater Biodiversity: Importance, Threats, Status and Conservation Challenges. *Biol. Rev.* 81 (2), 163–182. doi:10.1017/ s1464793105006950
- Fernández, S., Rodríguez-Martínez, S., Martínez, J. L., Garcia-Vazquez, E., and Ardura, A. (2019). How Can eDNA Contribute in Riverine Macroinvertebrate Assessment? A Metabarcoding Approach in the Nalón River (Asturias, Northern Spain). Environ. DNA 1, 385–401. doi:10.1002/edn3.40
- Fernandez, S., Sandin, M. M., Beaulieu, P. G., Clusa, L., Martinez, J. L., Ardura, A., et al. (2018). Environmental DNA for Freshwater Fish Monitoring: Insights for Conservation within a Protected Area. *PeerJ* 6, e4486. doi:10.7717/peerj.4486
- Froese, R., and Pauly, D. (2021). Fish Base. World Wide Web electronic publication. www.fishbase.org.
- Garcia de Leaniz, C. (2008). Weir Removal in Salmonid Streams: Implications, Challenges and Practicalities. *Hydrobiologia* 609, 83–96. doi:10.1007/s10750-008-9397-x
- Gavioli, A., Milardi, M., Castaldelli, G., Fano, E. A., and Soininen, J. (2019). Diversity Patterns of Native and Exotic Fish Species Suggest Homogenization Processes, but Partly Fail to Highlight Extinction Threats. *Divers. Distrib.* 25 (1), 983–994. doi:10.1111/ddi.12904
- Golden, C. D., Allison, E. H., Cheung, W. W. L., Dey, M. M., Halpern, B. S., McCauley, D. J., et al. (2016). Nutrition: Fall in Fish Catch Threatens Human Health. Nature 534 (7607), 317–320. doi:10.1038/534317a
- Gordoa, A., Dedeu, A. L., and Boada, J. (2019). Recreational Fishing in Spain: First National Estimates of fisher Population Size, Fishing Activity and fisher Social Profile. Fish. Res. 211, 1–12. doi:10.1016/j.fishres.2018.10.026
- Hackbart, V. C. S., de Lima, G. T. N. P., and Dos Santos, R. F. (2017). Theory and Practice of Water Ecosystem Services Valuation: Where Are We Going? Ecosystem Serv. 23, 218–227. doi:10.1016/j.ecoser.2016.12.010
- Hammer, Ø, Harper, D. A. T., and Ryan, P. D. (2001). PAST: Paleontological Statistics Software Package for Education and Data Analysis. *Palaeontol. Electron.* 4, 1–9.

- Han, M., Fukushima, M., Kameyama, S., Fukushima, T., and Matsushita, B. (2008).
 How Do Dams Affect Freshwater Fish Distributions in Japan? Statistical Analysis of Native and Nonnative Species with Various Life Histories. *Ecol. Res.* 23, 735–743. doi:10.1007/s11284-007-0432-6
- Holmquist, J. G., Schmidt-Gengenbach, J. M., and Yoshioka, B. B. (2008). High Dams and marine-freshwater Linkages: Effects on Native and Introduced Fauna in the Caribbean. *Conservation Biol.* 12, 621–630. doi:10.1111/j.1523-1739.1998.96427.x
- Horreo, J. L., and Garcia-Vazquez, E. (2011). Foreign Brown trout in Protected Landscapes as a Consequence of Connectivity. Fish. Manag. Ecol. 18, 431–436. doi:10.1111/j.1365-2400.2011.00803.x
- Jansson, R., Nilsson, C., and Malmqvist, B. (2007). Restoring Freshwater Ecosystems in Riverine Landscapes: The Roles of Connectivity and Recovery Processes. Freshw. Biol 52, 589–596. doi:10.1111/j.1365-2427.2007.01737.x
- Johnson, P. T., Olden, J. D., and Vander Zanden, M. J. (2008). Dam Invaders: Impoundments Facilitate Biological Invasions into Freshwaters. Front. Ecol. Environ. 6, 357–363. doi:10.1890/070156
- Juanes, F., Gephard, S., de la Hoz, J., Moran, P., Dopico, E., Horreo, J. L., et al. (2012). Restoration of Native Atlantic salmon Runs in Northern Spain: Do Costs Outweigh Benefits? Know. Manage. Aquat. Ecosyst. 402, 22. doi:10.1051/ kmae/2011078
- Kellner, E. (2019). Social Acceptance of a Multi-Purpose Reservoir in a Recently Deglaciated Landscape in the Swiss Alps. Sustainability 11, 3819. doi:10.3390/ sul1143819
- Kennedy, T. A., Naeem, S., Howe, K. M., Knops, J. M. H., Tilman, D., and Reich, P. (2002). Biodiversity as a Barrier to Ecological Invasion. *Nature* 417, 636–638. doi:10.1038/nature00776
- Kirchherr, J., Charles, K. J., and Walton, M. J. (2016). Multi-causal Pathways of Public Opposition to Dam Projects in Asia: A Fuzzy Set Qualitative Comparative Analysis (fsQCA). Glob. Environ. Change 41, 33–45. doi:10.1016/j.gloenvcha.2016.08.001
- Kochalski, S., Riepe, C., Fujitani, M., Aas, Ø., and Arlinghaus, R. (2019). Public Perception of River Fish Biodiversity in Four European Countries. *Conservation Biol.* 33 (1), 164–175. doi:10.1111/cobi.13180
- Kukkonen, J., Kärkkäinen, S., and Keinonen, T. (2018). Examining the Relationships between Factors Influencing Environmental Behaviour Among university Students. Sustainability 10 (11), 4294. doi:10.3390/su10114294
- Kumar, P., Johnson, B. A., Dasgupta, R., Avtar, R., Chakraborty, S., Kawai, M., et al. (2020). Participatory Approach for More Robust Water Resource Management: Case Study of the Santa Rosa Sub-watershed of the Philippines. Water 12, 1172. doi:10.3390/w12041172
- Leibowitz, S. C., Wigington, jr. P. K., Schofield, K. A., Alexander, L. C., Vanderhoof, M. K., Golden, H. E., et al. (2018). Connectivity of streams and wetlands to downstream waters: an integrated systems framework. *J. Am. Water Resour. Assoc.* 54, 298–322. doi:10.1111/1752-1688.12631
- Lejon, A. G. C., Malm Renöfält, B., and Nilsson, C. (2009). Conflicts Associated with Dam Removal in Sweden. Ecol. Soc. 14 (2), 4. doi:10.5751/es-02931-140204
- Letnic, M., Webb, J. K., Jessop, T. S., Florance, D., and Dempster, T. (2014).
 Artificial Water Points Facilitate the Spread of an Invasive Vertebrate in Arid Australia. J. Appl. Ecol. 51, 795–803. doi:10.1111/1365-2664.12232
- Limburg, K. E., and Waldman, J. R. (2009). Dramatic Declines in North Atlantic Diadromous Fishes. *Bioscience* 59, 955–965. doi:10.1525/bio.2009.59.11.7
- Magilligan, F. J., Graber, B. E., Nislow, K. H., Chipman, J. W., Sneddon, C. S., and Fox, C. A. (2016). River Restoration by Dam Removal: Enhancing Connectivity at Watershed Scales. *Elem. Sci. Anthr.* 4, 000108. doi:10.12952/ journal.elementa.000108
- Mahmoud, M., Liu, Y., Hartmann, H., Stewart, S., Wagener, T., Semmens, D., et al. (2009). A Formal Framework for Scenario Development in Support of Environmental Decision-Making. *Environ. Model. Softw.* 24, 798–808. doi:10.1016/j.envsoft.2008.11.010
- Malmqvist, B., and Rundle, S. (2002). Threats to the Running Water Ecosystems of the World. Envir. Conserv. 29, 134–153. doi:10.1017/s0376892902000097
- Milardi, M., Aschonitis, V., Gavioli, A., Lanzoni, M., Fano, E. A., and Castaldelli, G. (2018). Run to the hills: Exotic Fish Invasions and Water Quality Degradation Drive Native Fish to Higher Altitudes. Sci. Total Environ. 624, 1325–1335. doi:10.1016/j.scitotenv.2017.12.237
- Moreno-Sanchez, R., Maldonado, J. H., Wunder, S., and Borda-Almanza, C. (2012). Heterogeneous Users and Willingness to Pay in an Ongoing

- Payment for Watershed protection Initiative in the Colombian Andes. *Ecol. Econ.* 75, 126–134. doi:10.1016/j.ecolecon.2012.01.009
- Nicosia, K., Daaram, S., Edelman, B., Gedrich, L., He, E., McNeilly, S., et al. (2014).
 Determining the Willingness to Pay for Ecosystem Service Restoration in a Degraded Coastal Watershed: A Ninth Grade Investigation. *Ecol. Econ.* 104, 145–151. doi:10.1016/j.ecolecon.2014.02.010
- Nislow, K. H., Hudy, M., Letcher, B. H., and Smith, E. P. (2011). Variation in Local Abundance and Species Richness of Stream Fishes in Relation to Dispersal Barriers: Implications for Management and Conservation. Freshw. Biol. 56, 2135–2144. doi:10.1111/j.1365-2427.2011.02634.x
- Rabe, S.-E., Gantenbein, R., Richter, K.-F., and Grêt-Regamey, A. (2018). Increasing the Credibility of Expert-Based Models with Preference Surveys -Mapping Recreation in the Riverine Zone. *Ecosystem Serv.* 31 (C), 308–317. doi:10.1016/j.ecoser.2017.12.011
- Resende, F. M., Fernandes, G. W., Andrade, D. C., and Néder, H. D. (2017). Economic Valuation of the Ecosystem Services provided by a Protected Area in the Brazilian Cerrado: Application of the Contingent Valuation Method. *Braz. J. Biol.* 77, 762–773. doi:10.1590/1519-6984.21215
- Santos, R. M. B., Sanches Fernandes, L. F., Cortes, R. M. V., Varandas, S. G. P., Jesus, J. J. B., and Pacheco, F. A. L. (2017). Integrative Assessment of River Damming Impacts on Aquatic Fauna in a Portuguese Reservoir. Sci. Total Environ. 601-602, 1108–1118. doi:10.1016/j.scitotenv.2017.05.255
- Sarker, R. C., and Gato-Trinidad, S. (2017). Current Issues in Water Demand Models Being Used in Australia: a Survey. Water e-Journal 2 (1), 1–11. doi:10.21139/wej.2017.001
- Schulz, C., Martin-Ortega, J., and Glenk, K. (2019). Understanding Public Views on a Dam Construction Boom: the Role of Values. Water Resour. Manage. 33, 4687–4700. doi:10.1007/s11269-019-02383-9
- Shephard, K., Harraway, J., Jowett, T., Lovelock, B., Skeaff, S., Slooten, L., et al. (2015). Longitudinal Analysis of the Environmental Attitudes of university Students. *Environ. Edu. Res.* 21, 805–820. doi:10.1080/13504622.2014.913126
- Siew, M. K., Yacob, M. R., Radam, A., Adamu, A., and Alias, E. F. (2015).
 Estimating Willingness to Pay for Wetland Conservation: A Contingent

- Valuation Study of Paya Indah Wetland, Selangor Malaysia. *Proced. Environ. Sci.* 30, 268–272. doi:10.1016/j.proenv.2015.10.048
- Su, G., Logez, M., Xu, J., Tao, S., Villéger, S., and Brosse, S. (2021). Human Impacts on Global Freshwater Fish Biodiversity. Science 371 (6531), 835–838. doi:10.1126/science.abd3369
- Tuncer, G., Tekkaya, C., Sungur, S., Cakiroglu, J., Ertepinar, H., and Kaplowitz, M. (2009). Assessing Pre-service Teachers' Environmental Literacy in Turkey as a Mean to Develop Teacher Education Programs. *Int. J. Educ. Dev.* 29, 426–436. doi:10.1016/j.ijedudev.2008.10.003
- Valiente, A. G., Juanes, F., and Garcia-Vazquez, E. (2011). Increasing Regional Temperatures Associated with Delays in Atlantic salmon Sea-Run Timing at the Southern Edge of the European Distribution. *Trans. Am. Fish. Soc.* 140, 367–373. doi:10.1080/00028487.2011.557018
- Velasco, A. M., Pérez-Ruzafa, A., Martínez-Paz, J. M., and Marcos, C. (2018). Ecosystem Services and Main Environmental Risks in a Coastal Lagoon (Mar Menor, Murcia, SE Spain): The Public Perception. J. Nat. Conservation 43, 180–189. doi:10.1016/j.jnc.2017.11.002
- Verkerk, P., Sánchez, A., Libbrecht, S., Broekman, A., Bruggeman, A., Daly-Hassen, H., et al. (2017). A Participatory Approach for Adapting River Basins to Climate Change. Water 9, 958. doi:10.3390/w9120958
- Winfield, I. J. (2016). Conservation of Freshwater Fishes. J. Fish. Biol. 89, 2465–2466. doi:10.1111/jfb.13146

Conflict of Interest: The authors declare that the research was conducted in the absence of any commercial or financial relationships that could be construed as a potential conflict of interest.

Copyright © 2021 Arboleya, Fernández, Clusa, Dopico and Garcia-Vazquez. This is an open-access article distributed under the terms of the Creative Commons Attribution License (CC BY). The use, distribution or reproduction in other forums is permitted, provided the original author(s) and the copyright owner(s) are credited and that the original publication in this journal is cited, in accordance with accepted academic practice. No use, distribution or reproduction is permitted which does not comply with these terms.