



Greenway Cyclists' Visual Perception and Landscape Imagery Assessment

Hui He^{1,2}, Jiamin Li^{1*}, Xiaowu Lin³ and Yanwei Yu¹

¹ School of Architecture & Urban Planning, Huazhong University of Science and Technology, Wuhan, China, ² Hubei Engineering and Technology Research Center of Urbanization, Wuhan, China, ³ Xiamen Urban Planning & Design Institute, Xiamen, China

Greenway is a kind of corridors in the city that takes natural elements as the main constituent foundation and connects open spaces with functions such as leisure and recreation. The assessment of the built greenway is a review of the past construction experiences, and it is also a supplement and improvement to the future greenway planning concept system, which has important academic and application value. This study will explore how greenway design factors influenced the local cyclists' perception of the landscape using on-site questionnaire and photo rating method. The results indicated that greenways with continuous cycling paths, high security awareness, open landscapes, and rich human activities evoke positive perceptions. Among the visual elements, natural elements such as plants and sky are more favorable than artificial elements. The research results show that the formation of greenway cyclists' landscape imagery is affected by visual perception elements, which suggests that special consideration should be given to the laws of cyclists' mental perception when designing greenways.

OPEN ACCESS

Edited by:

Zhonghua Gou, Griffith University, Australia

Reviewed by:

Yi Lu, City University of Hong Kong, Hong Kong Jegan Ramakrishnan, Griffith University, Australia

*Correspondence:

Jiamin Li xueliepiao@163.com; 1194492575@qq.com

Specialty section:

This article was submitted to Environmental Psychology, a section of the journal Frontiers in Psychology

Received: 24 March 2020 Accepted: 10 March 2021 Published: 21 May 2021

Citation:

He H, Li J, Lin X and Yu Y (2021) Greenway Cyclists' Visual Perception and Landscape Imagery Assessment. Front. Psychol. 12:541469. doi: 10.3389/fpsyg.2021.541469 Keywords: visual perception, landscape imagery, greenway design, cycling, assessment

INTRODUCTION

Environmental behavior studies and environmental psychology consider the interrelationship between people (users) and the physical (built) environment (Gifford, 1987; Moore, 1987; Yulian and Zhengfan, 2001; McCormack et al., 2010). This allows spatial environment research to be combined with environmental factors and cognitive behavior mechanism exploration, conducive to providing user-friendly design suggestions for space optimization and promotion.

The concept of greenway originated in the 1970s (Charles, 1995). It refers to corridors of linear green open space with ecological significance, leisure and recreation functions, and even historical and cultural values. Since 1985, Chinese scholars have successively introduced foreign greenway concepts, values, and practices, and have begun to make suggestions for improvement of urban green space systems and ecological infrastructure based on the principles of landscape ecology (Bin, 1985; Jianshuang and Fei, 2010; Kairan, 2010). Since 2009, China's Pearl River Delta area[®] has been constructing greenways, a trend that has since expanded into Beijing, Wuhan, Chengdu, Changsha, and other cities (Xinhua News Agency, 2019).

Previous studies of greenways focused mainly on ecological network systems (Flores et al., 1998; Jim and Chen, 2003). However, with more attention given to the health of urban residents, research on environmental factors and healthy behaviors has begun to increase, and the fitness and sports

1

function of the greenway has received more attention (Fitzhugh Eugene et al., 2010; Tully Mark et al., 2013; Frank et al., 2019; Hongyun et al., 2019). Research focusing on greenways for cycling space and other sports activities needs to be urgently undertaken.

Current research into the greenway cycling environment mainly relies on the comprehensive analysis of cycling environment element assessment and subjective assessment of cyclists (Tsui-Yun and Yann-Jou, 2007). There are three shortcomings in the research on greenway cycling (Moore, 1987) insufficient attention to the difference between greenway cycling and other physical activities (i.e., jogging, running) (Gifford, 1987) insufficient attention to the difference between greenway cycling and other types of cycling; and (Yulian and Zhengfan, 2001) the impact of landscape elements on cycling. In particular, the quantitative analysis of environmental elements of perception assessment is insufficient (He et al., 2019; Liu Song and Wanchen, 2020). The small number of case studies that fully consider the cyclist's behavior and assessment perception limits the assessment of the cycling environment².

China's official policy[®] specifies the facility configuration requirements in greenway design but lacks a scientific assessment system for the landscape quality generated by these elements. In essence, the understanding of the relationship between the quality of landscape design with users' perception and assessment is still insufficient. This study investigated the influential factors and patterns of a cyclist's visual perception of the greenway landscape to enrich the design theory and construction guidelines of urban greenways.

CORE CONCEPTS

Visual Perception

Visual perception is a physiological function, which relies on visual senses and information processing organs (Rogers, 2011). Visual perception is the main source of information, including color, shape, depth, and dynamics. This information is processed and interpreted to develop a deeper understanding of the objective world (Gogel, 1962; Wei, 2006; Lengen, 2015). Visual perception is accompanied by subjective correction of information translation, a topic that psychology and brain science scholars are committed to research (Tayal, 1972; Pylyshyn, 1999).

In the landscape field, the study of visual perception fundamentally explores the essence of beauty (favorability, attractiveness, or preference). Visual esthetic quality entails the philosophical debate between Platonic and Kant-style beauty[®] (Terry and Wither, 2001; Wang et al., 2006), thus promoting the fusion of perception research on subjective judgment and objective characteristics (Lange and Legwaila, 2012). The study of perceptual laws (Shen, 2005) has advanced steadily with improvements in science and technology, as new technologies, such as ophthalmography and holographic projection, are applied to this research field.

Landscape assessment is inseparable from analysis of multisensory elements, especially the visual elements (Gan et al., 2014). In terms of visual perception, there are two research difficulties. The first is the identification of visual perception elements (Yanga et al., 2009). Not all types of visual information can be accurately identified. Advances in image recognition technology mean surveys use photo data for machine analysis instead of traditional manual identification (Lai et al., 2014; Gebru et al., 2017), which allows the current mainstream research to obtain basic information such as color, attribute, quantity, and scale. Jun analyzed the calculation method of the green view index and proposed that the distance between the observer and the green environment could affect the final value (Bin-vi, 2015). This means that future research will be more closely linked with psychology and brain science to obtain more reliable data (Coltheart, 2004). The other research difficulty is the quantification of visual perception results. Liu's research explained the principle of subjective perception in the translation of objective environmental information of landscapes. He established a quantitative assessment standard and index system and proposed a technical method for measuring and simulating landscape openness and serene ranking (Liu et al., 2017). This work plays an important role in the further construction of a multi-level weight evaluation system. There is still a lack of scientific and quantitative models, and further research on neurophysiological technology and brain imaging technology is needed (Taira, 2017).

Cycling is a type of motion and greenway cyclists often cycle with a speed of 10–25 km/h, so that the greenway becomes a fastmoving landscape (Jian, 2017). This differs from the exploration of moving objects in previous research on visual perception (Sachsenweger, 1986; López-Moliner et al., 2004), as cyclists are the moving subjects. The relationship between the environment and the cyclists can also change with the cycling speed, viewing direction, and angle of sight (Liang et al., 2002; Santillán and Barraza, 2019).

Landscape Imagery

The concept of landscape is the whole of its form and function, with the totality of subjective and objective interaction, and being perceived is one of its inherent attributes⁽⁵⁾. Whether in eastern or western culture, the earliest meaning of landscape derives from visual esthetics. During the Renaissance, landscape gradually became an esthetic object from the background of human existence, and natural landscape gardens became one of the expressions of human artistic esthetics (Pedroli and Pinto-Correia, 2006; Stobbelaar and Pedroli, 2011). In 1935, Chinese silviculturist Chen Zhi's Introduction to Gardening introduced the Japanese character "landscape" into China. Chen Zhi's work described the basic meaning of traditional gardens and landscapes and introduced characteristics of visual esthetics (Zhi, 1935; Guang-si, 2006). Landscape imagery is a composite concept and an important influence in the conception and formal expression of landscape design, audience perceptual experience, and consciousness (Michael and Stephen, 1994).

Research on landscape imagery mostly focuses on the perception of physical landscape environment, reflecting a consensus regarding landscape consciousness (Nohl, 2001; Lei, 2014). Ding believes that the generalization and abstraction of specific landscape images can reflect the local cultural and

historical characteristics and can be understood as a specific "landscape imagery unit" of the place (Shao-gang, 2011).

Landscape imagery assessment research methods commonly use social investigation and statistical analysis, such as importance-performance analysis (O'Leary and Lee, 2016) and semantic differential (SD) methods (Cao and Liang, 2004). These methods try to translate the viewers' perception results into quantitative indicators through semantic descriptions.

Considering that perceptual evaluation is a kind of subjective evaluation, research will generally adopt public preference surveys to enhance the effectiveness of evaluation (Clay and Daniel, 2000; Kalivoda et al., 2014; Gao et al., 2019). Xu uses the SD method and scenic beauty estimation to explore the esthetic differences underpinning landscape assessment and proposed that landscape design should pay more attention to the diversity of user types, considering both functionality and esthetics (Wang et al., 2006; Da-wei, 2014; Vessel et al., 2018).

In the study presented here, the differences in the elements of the perception results of different observers will be summarized, some image structure models will be drawn, and the overall image space cognition results will be further explored (Chaolin and Guochen, 2001; Wei, 2006; Yuehao et al., 2019).

MATERIALS AND METHODS

Study Area (Site)

The 102-km Eastlake Greenway, located in the city center of Wuhan Eastlake Ecological Tourism National-level Scenic Area[®], is the "ecological green heart" for locals.

All the loops of the greenway connect the five major areas of the overall scenic area where one can enjoy a variety of natural sceneries: mountains, lakes, forests, wetlands, islands, and fields (Wuhan Donghu Green Road Operation Management Co., Ltd., 2019). UN-Habitat described Eastlake Greenway as "China's demonstration of improving urban public space." (UNHABITAT, 2019) Contrasted with countryside greenway, it is a unique city greenway with entrances distributed over three districts in Wuhan for easy access for its citizens (Chao and Xuan, 2017). Our preliminary studies showed that more than 60% of users chose to cycle along the greenway (He et al., 2019).

The greenway is divided into two phases (Phase I finished in 2016, and Phase II in 2017) (**Figure 1**). The research object in Phase II consists of three parts: Baima Road, Tingtao Road, and Senlin Road (Wuhan Donghu Green Road Operation Management Co., Ltd., 2019)⁽⁷⁾.

Baima Road is 14.7 km and mainly includes two islands and a lake-long embankment with miles of peach blossoms. This area was designed as a city waterfront ecological art zone and provides an important image of an urban portal because of its location. Tingtao Road is 9.02 km, and was designed as an urban garden, combining historical culture with natural scenery for public fitness and enjoyment. Senlin Road is 26.22 km and located in a natural forest park. It connects multiple botanical gardens and a series of outdoor activity areas.

Phase II is described as wilder and fun in that it is more closely connected with nature than Phase I. The visual landscape is more

beautiful, and the cultural connotations are more abundant. In terms of the cycling experience, Phase II has more gentle trails, the natural ecology is plentiful, and there are a greater variety of route options for ecological exploration and reflection (Hongxia and Jingang, 2019; Xiao, 2019).

Methods

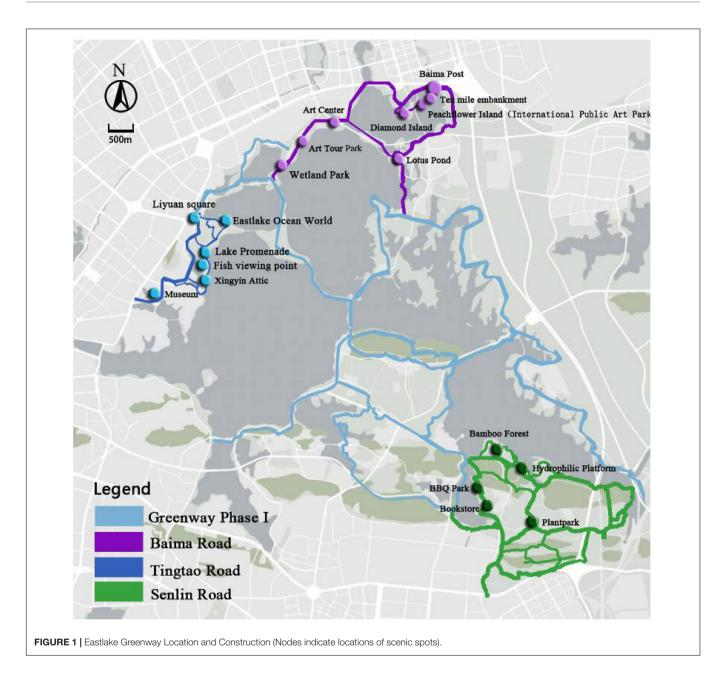
Based on the research purpose of exploring the relationship between greenway cyclists'visual landscape elements and imagery perception assessment, this study mainly used comprehensive landscape analysis and assessment (Jiong-wei et al., 2010). The overall evaluation belongs to post-use evaluation (POE) and case empirical investigation. The main research methods can be introduced in three stages:

The first was to collect information through random questionnaire surveys, including cyclists' basic socio-economic attributes, and greenway use characteristics – especially cycling activity characteristics during specific time periods (working days and non-working days) – for subsequent observation and comparison.

Second, for the study of visual landscape elements, this study mainly considered the impact of the environment on cycling activities. Thus, we did not focus on the ecological nature of the landscape, or the combination of vegetation, biodiversity, and accessibility studies. The compound effects of non-visual factors were not considered, as we rather tried to avoid the interference of these factors (choosing survey days with similar weather conditions). Therefore, in addition to recording the types and characteristics of the elements, the observation of visual elements itself contained the subjective assignment of the investigator, especially esthetic imagery perception (Kongjian, 1986). Past research typically used comprehensive qualitative and quantitative assessment (Genoveva, 1995; Gobster Paul, 1999; Akbar and Hale, 2003). Specifically, before the survey, the effect of the visual landscape was clarified using pictures with the upper and lower limits of the score, and scores were assigned based on this reference. In addition, with the help of image analysis technology and expert scoring methods, computer programs were used to analyze and calculate the visual elements of the on-site (node) photographs taken by the investigators on the field survey. At the same time, planning and design professionals scored the visual quality of these photographs as a reference for evaluation.

In our survey, visual elements were classified into natural elements and artificial elements (**Table 1**). Each element was scored and semantically described, including shape, color, attribute, scale, and intuitive feeling. Semantic statistical node description was used to determine the type of information that will receive more attention when scoring quality in the visual landscape.

Third, the SD method was mainly adopted for the evaluation of image perception (Junhua, 2004) and cognitive map technology (Lynch, 1960). Image perception described the subjective feelings of the cyclists in the photographs of the nodes with semantic word pairs, and assigned specific scores to obtain their quantitative perceptual evaluation. This is actually the establishment of a "transformation box" that converts



cognitive feelings that are not easily expressed – including semantic adjectives, ordering of judgments, value orientation, and cultural associations – into relatively visible, computable scores (Tveit et al., 2006). A five-point assessment scale was used in this research, with scores of -2, -1, 0, 1, and 2, representing "very poor," "poor," "average," "good," and "very good," respectively. The scoring was applied to 22 assessment items (**Table 2**), and the final score was divided into eight intervals (categories) from lowest to highest. A cognitive map was used with interviewees who were asked to mark the most memorable spatial points on the map with text information removed, and to try to describe and evaluate these anchor points[®], before finally superimposing these nodes on the space to form an imagery structure. Through the greenway cyclists' visual landscape elements and imagery perception assessment, a spatial correspondence was established and used to explore whether there is a relationship between the two, and whether there are differences in the degree of influence of different types of visual landscape elements. This stage will simply make preliminary judgments using statistics (SPSS correlation analysis) without in-depth exploration.

Data Collection

Data collection was mainly completed through field surveys that investigators chose to undertake on working and non-working days in May 2019[®].

A total of 64 professional students were divided into two groups, a recording group and a questionnaire interview group.

Greenway Cyclists' Perception Evolution

The recording group took 1289 photographs of 678 nodes and evaluated features from a cycling perspective⁽¹⁾. To ensure a sufficient number of pictures, the node photographs needed to contain records of at least every 100 meters. Therefore, it was found that there are differences in the continuity of the cycling routes (**Figure 2**). There are some routes in the three greenways likely to affect the subjective feelings of cyclists because of the slope, pruning, and impassable conditions such as road maintenance. Professional students also took 672 node pictures with higher visual quality based on their own judgment. The questionnaire interview group randomly

TABLE 1 Visual landscape element evaluation table.

Node number:⊡	Туре	Score& description *Suggested description
Natural Elements	Mountain	*Height, slope
	Water	*Color, clarity, openness
	Plants (i.e., trees, shrubs, lawns, flowers)	*Richness, matching degree, sense of space
	Animals	*Type, psychological feeling
Artificial Elements	Facilities (Environmental, Rest, Guide facilities)	*Type, fashionable
	Vehicles	*Quantity
	Roads	*Width, material, color, straightness, slope
	Fence or block	*Function, form, psychological feeling
	Buildings (commercial, public service)	*Function, form, psychological feeling
	Landscape sketches (sculptures, water features, lights, flower stands, scenery walls, leaking windows)	*Type, fashionable
	Parking, roadblocks, telephone poles	*Type, fashionable
Pedestrians	Behaviors	*Quantity

TABLE 2 Semantic assessment items and adjective pairs

distributed questionnaires and cognitive maps to greenway cyclists to obtain basic user information and use characteristics. They focused on recording the visual and semantic description of the nodes drawn by the cyclists. In the end, 237 valid questionnaires and 129 cognitive maps were obtained^[1].

RESULTS

User Characteristics

User characteristic data comes from questionnaire interviews that included four main parts: basic information about cyclists, characteristics of greenway use, comprehensive scoring and semantic description selection, and cognitive maps of the three greenways.

Basic Information About Cyclists

Based on previous studies and our own observations, most cyclists were local citizens. Additional information, such as gender, was collected through the questionnaires (**Table 3**). Slight differences in gender, age, and work attributes may reflect variations in the public's enthusiasm for the greenway space and the experiences it offers for all ages and interests.

The statistical results show the gender ratio for cycling on weekends is very similar, while more men cycle on workdays than women. The 18–40 age group comprises the main user group, and most people were non-professionals, which conforms to general survey expectations.

Characteristics of Greenway Use

Through the questionnaires, a simple understanding of the cyclists' behaviors was obtained (**Table 4**). The scenic area service coverage is expansive, and the cyclists sampled were in a limited area. The main functional needs of the greenway specified by the cyclists were physical exercise and enjoyment of beautiful scenery. Due to differences in functional requirements, work schedule, transportation costs, and riding frequency were higher during the weekends when the time spent cycling for exercise was usually 1-2 h. The viewing route covered by these cyclists tended to be relatively long, and the speed was relatively fast.

Assessment items	Semantic adjective pair	Score (-2~2)	Assessment items	Semantic Adjective Pair	Score (-2~2)
Sense of Space	Open~Closed		Naturalization	Natural~Artificial	0000
Lightness	Bright~Dark		Vegetation Cover	High~Low	
Layering	Layered~Blurred		Esthetic Sense	Beautiful~Devoid of Beauty	
Rhythm	Strong Rhythm~Weak Rhythm		Coordination	Coordinated~Disharmony	
Ambiguity	Atmosphere~No Atmosphere		Pleasure	Pleasant~Unpleasant	
Color Richness	Colorful~Monochrome		Closeness	Close~Alienated	
Continuity	Continuous~Discontinuous		Impression	Impressive~Weak Impression	
Neatness	Accordant~Messy		Change	Variable~Lack of Change	
Attractiveness	Attractive~Unattractive		Quietness	Quiet~Noisy	
Vitality	Living~Lifeless		Dynamic	Dynamic~Not Dynamic	
Freshness	Novelty~Ordinary		Security	Safe~Unsafe	

*Score"-*2, -*2, 0, 1, 2" represent "very poor, poor, general, good, and very good".

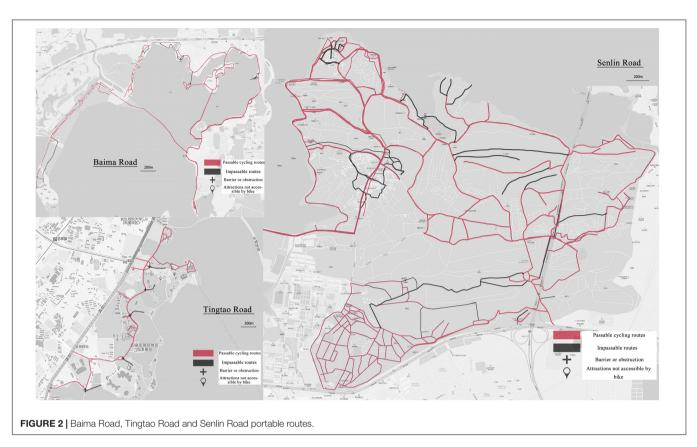


TABLE 3 | Basic information of cyclists.

Category	Weekend			Workday				
	Baima road	Tingtao road	Senlin road	Baima road	Tingtao road	Senlin road		
Gender								
Female	44.12%	40.7%	40.3%	29.2%	33.3%	41.1%		
Male	55.88%	59.3%	59.7%	70.8%	66.7%	58.9%		
Age								
Under 18	0	3.7%	8.33%	4.17%	0	3.57%		
18–40	73.5%	88.9%	75%	62.5%	87.5%	75%		
40–60	20.58%	7.4%	16.67%	20.84%	12.5%	17.86%		
Over 60	5.88%	0	0	12.5%	0	3.57%		
Occupation								
Non-design related	94.1%	88.9%	84.7%	66.7%	83.3%	78.6%		
Design related	5.9%	11.1%	15.3%	33.3%	16.7%	21.4%		

More leisurely cycling activities were influenced by the greenway nodes, rest facilities, interaction with the environment, and other behaviors interspersed throughout the leisure cycling excursions, when the ride time was relatively short.

Comprehensive Scoring and Semantic Description Selection

Cyclists' perception scores were determined over a relatively short time, so their recorded experience tended to be more general, resulting in a rough estimate of their overall perception of the landscape (**Table 5**). The results revealed some common elements of cyclists' perceptions among the three roads: an appreciation of the greenway's beautiful natural scenery and the good air quality for certain social leisure activities. Adjectives used to describe the cyclists' experience of the landscape frequently included words such as "pleasure," followed by "close" and "vibrant." Cyclists generally believed that the first thing that attracted them during their cycling excursion was the presence of rich natural elements, followed by the designed plantings/gardens and waterfront areas. Most cyclists believed the greenway to be unique in its beauty, superior to typical parks and sports venues.

TABLE 4 | Characteristics of greenway use.

Category		Weekend		Workday				
	Baima road	Tingtao road	Senlin road	Baima road	Tingtao road	Senlin road		
Source								
Less than 10 km	88.24%	70.4%	88.9%	87.5%	80.4%	75%		
10–30 km	5.94%	25.9%	6.5%	12.5%	11.3%	3.57%		
Over 30 km	5.82%	3.7%	4.6%	0	8.3%	21.43%		
Frequency								
More than 3 times a week	23.53%	7.41%	16.67%	33.3%	29.17%	25%		
About 1–3 times a week	20.59%	22.22%	20.83%	20.83%	4.17%	10.71%		
About once a week	23.53%	22.22%	27.78%	8.33%	12.5%	17.86%		
Less than once a week	2.94%	48.15%	34.72%	37.5%	54.2%	46.43%		
Goal(Multiple choice)								
Exercise	76.47%	55.56%	66.7%	45.8%	37.5%	57.14%		
View	67.65%	61.2%	48.6%	45.8%	41.7%	49.91%		
Others	9.86%	23.21%	13.6%	12.67%	11.67%	11.79%		
Riding time								
Within 30 min	3.88%	14.81%	12.5%	8.33%	33.3%	23.21%		
30–60 min	23.53%	44.44%	39.11%	29.71%	37.5%	22.63%		
60–120 min	46.12%	11.11%	26.65%	26.6%	12.6%	25.71%		
More than 2 h	26.47%	29.63%	21.74%	35.36%	16.67%	28.45%		

TABLE 5 | Cyclist's comprehensive scoring and semantic description selection.

Category		Weekend		Workday				
	Baima road	Tingtao road	Senlin road	Baima road	Tingtao road	Senlin road		
Average rating (Full score is 10)	7.86	7.62	7.95	7.75	7.71	7.81		
Best service top 3	①Natural scenery,②air quality,③social leisure	①Natural scenery②air quality③social leisure	①Natural scenery②air quality③social leisure	①Natural scenery②air quality,③social leisure	①Natural scenery②air quality③social leisure	①Natural scenery②air quality③social leisure		
Adjective words used more	①Pleasant②close③vitality	①Pleasure②closeness③vitality, freshness	①Pleasant②close③vitality	①Pleasant ②close ③vitality	①Pleasant②close③vitality	①Pleasant②close③vitality		
Attracting visual elements	 ①Natural elements ②plant colors and species ③waterfront design 	 ①Natural elements ②plant colors and species ③waterfront design 	 ①Natural elements ②plant colors and species ③waterfront design 	 ①Natural elements ②plant colors and species ③waterfront design 	 ①Natural elements, ②plant colors and species ③waterfront design 	 ①Natural elements ②plant colors and species ③waterfront design 		
Characteristic feeling	61.8% can feel the unique beauty	77.8% can feel the unique beauty	75% can feel the unique beauty	66.7% can feel the unique beauty	100% can feel the unique beauty	76.8% can feel the unique beauty		

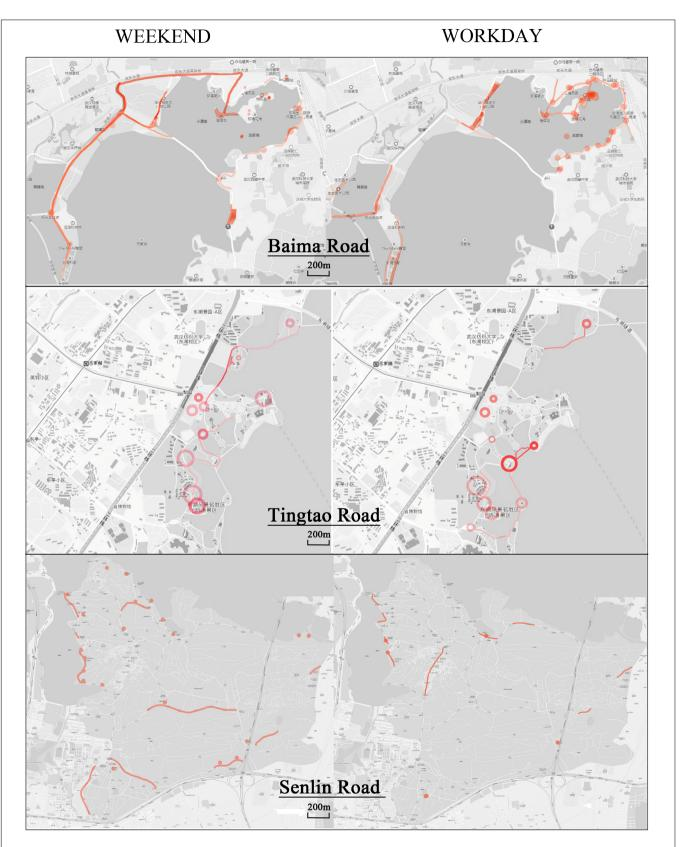
Cyclists' Cognitive Maps

After superimposing the image nodes and paths drawn by the interviewed cyclists, a preliminary imagery space diagram was obtained (**Figure 3**). Many had difficulties in identifying the physical location of landscape imagery and were only able to provide a fuzzy spatial scope area. Others were quick to identify the impression of the pictured landscape node and were able to provide a detailed description of the landscape characteristics and their feelings related to the scene.

Features of Landscape Visual Elements

With the help of an App, "Cats' Eye Quadrant" ⁽²⁾, we were able to quantify the number of people, number of motor vehicles, and the area rate in photographs (**Table 6**). The number of vehicles can reflect on-site activity conditions and the degree of motor vehicle interference. The area rate reflects the visual structure of the landscape. Relationships between node data and equidistant record data can also reflect a given rider's preferences.

From the results of the photo analysis, the average green viewing rate of the three green roads reached 49.76%, the





Study		Observation	Number of	Number of	Number of motor	Building area	Green	Road area	Sky area
Object	Day	type	photos	people	vehicles	ratio(%)	rate(%)	ratio(%)	ratio(%)
Baima Road Workday Weekend	Workday	Isometric Average	86	0.5	0.16	2.97	39.3	29.28	20.93
	Node Average	115	0.12	0	5.97	50.24	9.56	24.11	
	Weekend	Isometric Average	85	2.1	0.08	5.2	40.32	20.45	22.54
	Node Average	112	0.63	0.02	5.49	53.68	9.23	19.52	
Tingtao Road	Workday	Isometric Average	40	1.98	1.33	9.08	45.11	23.38	5.77
		Node Average	23	1.86	1.88	5.91	48.85	17.77	0
	Weekend	Isometric Average	39	3.97	0.97	7.65	48.85	17.88	8.25
		Node Average	20	4.22	1.43	4.89	57.55	12.25	10.01
Senlin Road Workday	Workday	Isometric Average	181	1.22	0.29	3.33	51.85	20.64	14.76
		Node Average	203	0.49	0.19	5.68	54.21	14.95	15.96
	Weekend	Isometric Average	180	2.17	0.5	3.81	51.14	18.6	15.41
		Node Average	205	1.08	0.21	4.76	55.98	14.25	15.65

TABLE 6 | Landscape elements indicators.

sky rate was 14.4%, the road 17.35%, and the building at about 5.4%. Natural elements occupy a dominant position in the landscape vision, indicating that the overall quality of the landscape on the greenway cycling route is relatively good, but at the same time the lowest green viewing rate was 39.3%. This may be related to the fact that Baima Road is still in the optimization period, and some street trees have only been planted for a short time and their growth is limited. Tingtao Road, which was originally a private garden, is now easily accessible by visitors and is known for its historical and cultural heritage. However, the high frequency of motor vehicles may interfere with slower-moving activities. Additionally, this area did not show significant variation in relation to the time period. Senlin Road is the longest and most complex trail in this study, and also the area with the most abundant landscape. The data show that activities varied considerably among equidistant records and node photographs. Combined with its landscape factor ratio, the overall green viewing rate was high, as expected due to the expansive natural landscape of this route.

Correlation Analysis of Landscape Perception

Score and Rider Attributes

The social characteristics of cyclists indicated that the main beneficiaries of the greenway are still primarily the local population and that preferences with respect to gender, age, and career are evident (**Table 7**). Male cyclists gave higher scores than women, indicating a potentially higher stress level for women than men that was not resolved during the greenway experience. Overall assessments by elderly and very young users were higher than those of young to middle-aged users. Middle-aged participants, as the main users, wanted more from their landscape environment. The overall low score given by professionals and design-related cyclists indicated their need for a greater range of experiences, longer cycling routes, and the potential incorporation of landscape features that allowed for special cross-regional activities.

TABLE 7 | Cyclists' assessment scores and features.

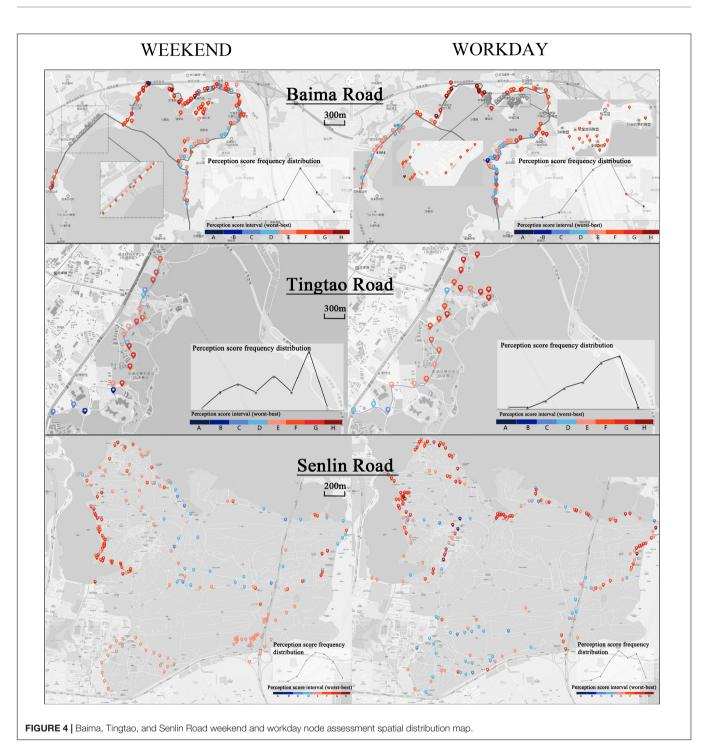
Features Scores	Features	3–5	5–7	8–10	Total
Gender	Male	0	57	136	193
	Female	11	23	45	79
Career	Related to Design	12	34	125	171
	Not Relevant to Design	11	45	45	101
Age	Below 18	0	0	12	12
	18–25	11	45	22	67
	26–30	0	11	23	34
	31–40	0	23	34	67
	41–50	0	0	45	45
	51–60	0	0	12	12
	60+	0	0	34	34

Score and Node Spatial Distribution

By assigning a score for each node to the space, a node assessment chart was obtained covering the three roads for weekends and workdays (**Figure 4**). The chart visually reflects the nodes that are more likely to have left a positive visual impression.

Judging from the spatial planning characteristics of the three greenways, they all make full use of the lakeside shoreline, especially Baima and Tingtao. Many landscape nodes are densely distributed in the waterfront area. Setting the cycling route in the waterfront area ensures sufficient visual openness. Therefore, the convex side of Baima has higher average scores than the concave side, and the whole of Tingtao is relatively homogeneous. At the same time, the waterfront area node of Senlin will be higher than the overall level of the mountain area.

In the design of the greenway environment, more public art sculptures are arranged on both sides of the Baima greenway route, which will also greatly attract the attention of cyclists and increase the attractiveness of the area. The Tingtao greenway route is surrounded by urban cultural public buildings (museums, libraries), entertainment venues (ocean parks, playgrounds), and residential buildings, yielding a relatively high vitality index that also increased the overall score. The design of Senlin also has these features. The western

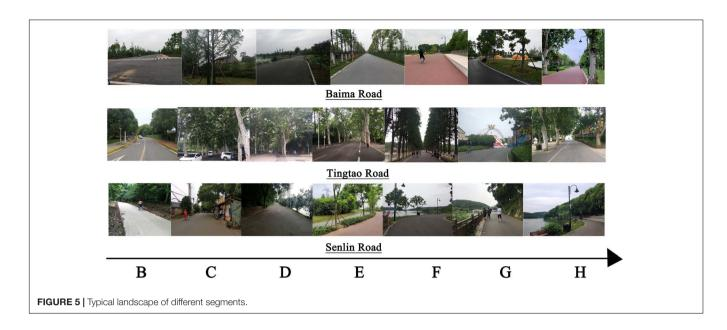


waterfront area is not only close to the university campus living area but also has creative bookstores, barbecue camping areas and other places to enhance vitality. In contrast, the east side is bounded by a busy road and the landscape feel and atmosphere of activities are both relatively poor.

Comparing the data on weekdays and weekends, it was found that the nodes in the middle and high scoring segments were appropriately reduced on weekends, and the degree of aggregation of nodes was appropriately increased. From the interview survey, it can be deduced that this is due to the crowding and lack of security caused by the increase in the number of weekend activities.

Scores and Visual Elements

Analysis of the pictures of the typical landscape nodes of the three roads (**Figure 5**) revealed that the proportions and positions of natural features conformed to the laws of graphical esthetics (Klix, 2001; Wagemans et al., 2012), and



the openness and brightness of a space objectively affected the visual perception of cyclists (Zhang et al., 2019). Structures with a sense of design can form stimuli in the scene, prompting cyclists to engage in conditioned reflection and cognitive imagery (Momtaz and Daliri, 2016).

Further statistical analyses of the feature area visitation rate and scoring results (**Tables 8**, **9**) were conducted to determine the internal relationship among factors. A negative correlation was identified between the perception of greenness and the number of cars, whereas building area and number of cars were positively correlated.

Our statistical results show that the green viewing rate had the greatest influence on the overall perception score. The remaining factors did not differ significantly in their influence, although the influence of roads and sky was high. Thus, for the overall landscape structure, green space and its related feelings had the greatest influence on visual perception (Kaplan and Kaplan, 1989; Maas et al., 2006; Jiang et al., 2014; Lindala and Hartig, 2015).

Imagery and Perception Elements

To further study which factors influenced the final perception score, the scores for each node in the three roads were analyzed separately (**Figure 6**), and the factors influencing different imagery structures were examined.

The Baima Road landscape makes full use of natural resources such as the mountains and water and the core position of the island in the lake. Thus, the entire cycling experience forms a coherent imagery space. As can be seen from the frequency chart, cyclists evaluated their overall sense of space, security, and coordination, followed by impression and beauty, and perceived deficits in the natural quality of the experience. According to the semantic description of typical nodes in each segment, the reasons for low scores were a lack of security (e.g., wide roads and motor vehicles) and disharmony in the landscape (e.g., architecture, municipal facilities). Interesting and novel sculptures, parking facilities, and rest facilities were key elements that appealed to cyclists. In addition to considering the road itself, cyclists also noted whether the surrounding environment showed change and natural rhythms, natural culture with rich connotations, and ecological diversity.

Tingtao Road is a traditional humanistic park-style greenway. Cultural resources are used to enhance the sense of experience and participation. Thus, cyclists can continuously enjoy the cultural scenery as forming a linked imagery space. The assessments for a sense of space, atmosphere, and coordination were high. The degrees of naturalization, quietness, and overall public opinion were more variable, revealing greater differences. Although vegetation cover was well recognized, the assessment of its natural quality was not high, indicating that the greenway landscape maintenance and restoration were not sustained. Combining this information with the analysis of the semantic description of typical nodes, we concluded that cyclists generally believed that plant maintenance management was poor. Some sections of the environment were described as "claustrophobic" and "not secure," with buildings obscuring the view. Neat and micro-transformed beautification nodes were preferred.

Cyclists in Senlin Road appeared to pay more attention to the route design and natural sense. Leisure activities and artistic sculptures enriched the cyclists' experience. Similar nodes combined with each other to form a fragmented imagery space. Cyclists gave high scores to the sense of space, followed by vegetation cover and attractiveness, with low scores for naturalization, freshness, dynamics, and security. Thus, the overall landscape design takes full account of the use of natural resources (Benjamin and Roland, 2002); however, certain deficits were evident in the humanized design and subsequent management. Combined with the semantic description, these data show the engineered structures and traffic facilities within the overall landscape were unsatisfying to cyclists. The cyclists preferred dedicated bicycle lanes, an improved route marking system, a wide field of view, and rich plantings/green space.

	Number of people	Number of motor vehicles	Building area ratio (%)	Green rate (%)	Road area ratio (%)
Number of people	9				
Relevance	1.000	0.179	0.139	-0.245	0.216
Visibility		0.008	0.040	0.000	0.001
Df	0	216	216	216	216
Number of motor	vehicles				
Relevance	0.179	1.000	-0.016	-0.133	0.275
Visibility	0.008		0.817	0.050	0.000
Df	216	0	216	216	216
Building area ration	0(%)				
Relevance	0.139	-0.016	1.000	-0.440	0.024
Visibility	0.040	0.817		0.000	0.725
Df	216	216	0	216	216
Green rate(%)					
Relevance	-0.245	-0.133	-0.440	1.000	-0.456
Visibility	0.000	0.050	0.000		0.000
Df	216	216	216	0	216
Road area ratio(%	6)				
Relevance	0.216	0.275	0.024	-0.456	1.000
Visibility	0.001	0.000	0.725	0.000	
Df	216	216	216	216	0

TABLE 9 | Analysis of objective elements and scoring distance.

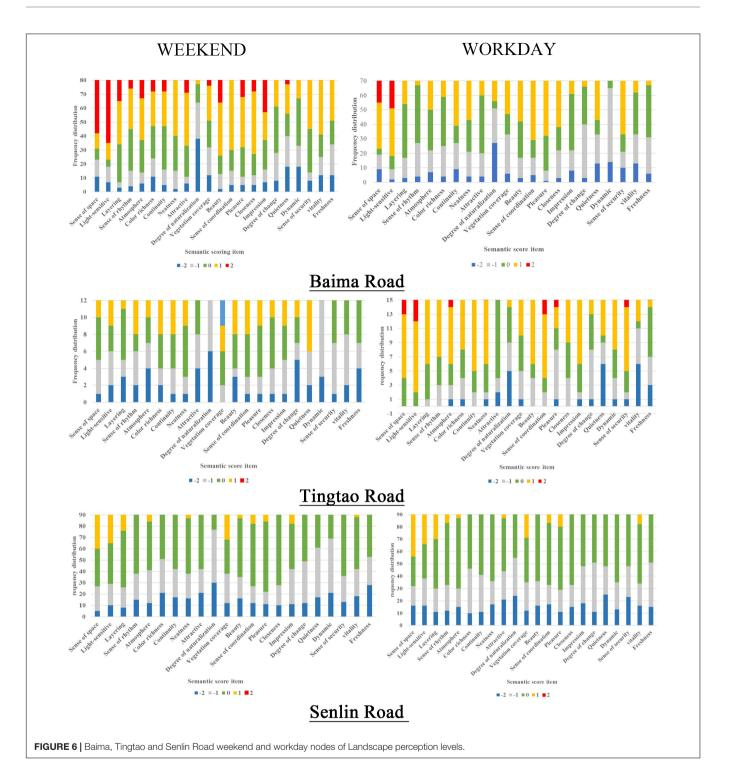
	Euclidean								
	Number of people	Number of motor vehicles	Building area ratio (%)	Green rate (%)	Road area ratio (%)	Sky area ratio (%)			
Number of people	0.000	61.457	252.911	1382.211	421.621	515.130			
Number of motor vehicles	61.457	.000	256.328	1396.189	426.911	527.689			
Building area ratio(%)	252.911	256.328	0.000	1332.513	429.879	507.947			
Green rate(%)	1382.211	1396.189	1332.513	0.000	1210.790	1147.075			
Road area ratio(%)	421.621	426.911	429.879	1210.790	0.000	490.002			
Sky area ratio(%)	515.130	527.689	507.947	1147.075	490.002	0.000			
Overall rating	378.880	390.379	414.867	1218.705	468.670	475.413			

According to the semantic description of the typical node, some sections (e.g., barbecue areas and parking areas) did not allow one to experience the greenway landscape. Thus, further management and consideration of the layout of commercial spaces in the scenic area are required. At the same time, rich vegetation and beautiful water scenery with a sense of designed construction (structures) were met with great enthusiasm by the cyclists.

Combined with the theory of spatial imagery, some impressive landscape node scenarios were in line with the principles of figure-ground, continuity, similarity (Arnheim and Shouyao, 1998), and fragments of broken imagery that ultimately constitute the imagery world of cyclists. Visual information was processed at psychological and esthetic levels (Valerie Gray Hardcastle, 2001). The cultural features of the imagery pattern can be considered in combination with the social characteristics of cyclists for further analysis.

DISCUSSION

Through the collection of indicators, it was found that cyclists offered positive assessments of the greenway landscape as a complex. In addition to choosing words with relatively positive meanings such as "pleasant, close, and vital," many cyclists also selected adjectives that focus on unsatisfactory environmental details. Different types of greenway visual landscape, sections, nodes of the same greenway, and even the same node in different time periods obtained different visual perception results, which fully confirms the subjective nature of visual assessment. The objective material environment still exists in a strongly subjective world – a view confirmed in this research (Zhou et al., 2014). However, the landscape imagery tended to produce a memory and cognitive blur due to the lack of effective venue memory for specific nodes along the way (Isola et al., 2011). In random interviews, the differences among the subjective values of cyclists



were considerable, as reflected in their judgments of the same scene. Their judgments also tended to be full of emotionally evocative adjectives.

This paper presented innovative research on the correlation between visual perception and landscape imagery for cyclists in the greenway, and some preliminary results were shared. There are limitations to the research design: One is that there is a compound effect between vision and other senses, especially hearing (Mack, 1979; Xuan, 2019). Many respondents mentioned the sound of running water or the sound of birds, and eye movement experiments could be considered as one way of improving the inclusion of this aspect (Ren and Kang, 2015; Xiangyi, 2017). The second is the neglect of the differences in the continuity of cycling routes, just like in many previous studies using photographs (Shen, 2005; Gan et al., 2014; Gebru et al., 2017). The third is that the understanding of visual perception is not deep enough (Tveit, 2009). Fourth, some scholars have proposed that cultural background is also an influencing factor of image perception (Coltheart, 2004; Stobbelaar and Pedroli, 2011).

CONCLUSION

Landscape Imagery Structure

The innate natural conditions and landscape design of different greenways are perceived in unique ways depending on cyclists' visual perception. The meaning of the space will differ accordingly, leading to differences in the local landscape imagery assessment. The three types of greenways in Phase II form a coherent, connected, and scattered (fragmented) imagery structure in the minds of cyclists.

Influencing Factors of Assessment

The needs of cyclists are relatively abstract in visual terms. However, research can translate these needs into continuous paths, safe environments, open landscapes, and rich human experiences. Natural elements such as plants and the sky are intrinsically more popular than artificial elements. A greenway with more linear paths for better visualization of the road ahead is the most basic need of cyclists. Additionally, if the field of vision is open, various elements are perceived to be instantaneously more pleasant in contrast to more crowded social areas with people and/or animals. The combination of these elements has an impact on perceptual assessment.

Citations:

0 The Pearl River Delta, located in the south-central part of Guangdong Province, is an important economic center in China.

⁽²⁾Based on the statistical results of research conducted by CNKI and WOS with the theme of "Greenway cycling."

⁽³⁾Guidelines for Greenway Design and Planning(2016), published by Ministry of Housing and Urban-Rural Development of PRC, is to guide scientifically plan and design greenways, to improve the level of greenway construction, and give full play to the comprehensive functions of greenways.

(1) The difference between the two esthetic viewpoints is whether the essence of beauty is "appearing beautiful" or "really beautiful." Kant only regards "sensory perception as the art of yardstick" and believes that true beauty always implies its moral consciousness and moral emotions. There is a fundamental difference in "appearing beauty" that only inspires sensual pleasure.

(*Beuropean Landscape Convention*, published by European Landscape Convention of the Council of Europe,2000. Official website: https://www.coe.int/en/web/landscape/home.

[®]According to the *Regulations on Scenic Spots* (2006) of the PRC, national-level scenic areas are approved by the State Council to be announced as national-level scenic areas. It refers to an area with ornamental, cultural, or scientific value, relatively concentrated natural landscapes and cultural landscapes, and a beautiful environment for people to visit or conduct scientific and cultural activities.

Deastlake has a long history, so many historical allusions are cited when naming the scenic spots and greenways: Baima refers the war horse of Lu Su, a famous general from the Three Kingdoms period of China in 208 A.D., was buried here; Tingtao scenic area was the private garden of the national capitalist Zhou Cangbai. After transformation, it became a public space, known as "One Scenery and One Garden, Listening to the Waves and Enjoying Pears"; Senlin means forests.

③Golledge believes that people's spatial cognition process is three-stage, and a specific "anchor points" plays a role in constructing an information system.Golledge R. Learning about urban environments[A]. In: Carlstein T, Parkes D, Thrift N. Timing space and spacing time, Vol.1[C]. London, Edward Arnold, 1979.

The climatic conditions on the survey days are as follows: weekend days, cloudy, 17–26°C, relative humidity 70%, level 4–5 northeast wind; workdays, cloudy, 30°C, relative humidity 59%, southeast wind level 3–4.

() The cyclists' standard horizontal viewing angle was about 45° , and the vertical angle of view ranged from 26° to 30° .

⁽¹⁾According to the statistical report of tourists on Eastlake Greenway, the average daily number of bicycle tourists is about 1375. The sampling rate of this random questionnaire survey is about 5.8%.

[®]"Cat's Eye Quadrant" is a survey and observation tool launched by the company *Urban Quadrant* based on mobile Internet and computational vision technology. The program can identify the number of people, vehicles, green viewing rate, sky rate and other indicators, where the green viewing rate and sky rate respectively refers to the area of the green plants and blue sky as a proportion of the total area of the photo. Company website: http://www.urbanxyz.com/.

DATA AVAILABILITY STATEMENT

The datasets generated for this study are available on request to the corresponding author.

ETHICS STATEMENT

Huazhong University of Science & Technology Human Ethics Committee waived the requirement for ethical approval for this study due to the following reasons: the study doesn't involve involuntary personal information investigations, and it doesn't involve any violation of the law. Written informed consent was obtained from the minor(s)' legal guardian/next of kin for the publication of any potentially identifiable images or data included in this article.

AUTHOR CONTRIBUTIONS

HH proposed the research direction. JL completed the experimental design and analysis and wrote the article.

XL participated in the field research and proposed the revision suggestion. YY participated in the field research and partial data analysis. All authors contributed to the article and approved the submitted version.

FUNDING

This work was supported by the National Natural Science Foundation of China (grant number: 5197082504).

REFERENCES

- Akbar, K. F., and Hale, W. H. G. (2003). Assessment of scenic beauty of the roadside vegetation in northern England. *Landsc. Urban. Plan* 63, 139–144. doi: 10.1016/S0169-2046(02)00185-8
- Arnheim, R., and Shouyao, T. (1998). Art and Vision Perception. Sichuan: People'S Publishing House.
- Benjamin, W. T., and Roland, J. B. (2002). How Do People Look at Natural Images? Progr. Neural Proc. Connect. Models Cogn. Perc. 2002, 193–205. doi: 10.1142/ 9789812777256_0016
- Bin, FU. (1985). Nishikawa Greenway Park, Okayama City, Japan. World Arch. 1985, 28–29. doi: 10.16414/j.wa.1985.02.006
- Bin-yi, L. (2015). The objective indicating of landscape architecture subjective perception: the objective information translation principle of digitization and quantitative assessment of visual perception for landscape architecture. *Chin. Landsc. Arch.* 31, 6–9. doi: 10.3969/j.issn.1000-6664.2015. 07.002
- Cao, J., and Liang, Y. (2004). The Scenic Investigation and Assessment of Nature Reserves in Beijing. *Chin. Landsc. Arch.* 2004, 77–81. doi: 10.3969/j.issn.1000-6664.2004.07.027
- Chao, C., and Xuan, W. (2017). World-class Lakeside Green Road: Poetic Habitat - Wuhan East Lake Green Road. Urban: Urban and Rural Construction.
- Chaolin, G. U., and Guochen, S. (2001). Urban Image Space and Main Factors in Beijing. *Acta Geogr. Sin.* 01, 64–74. doi: 10.3321/j.issn:0375-5444.2001. 01.008
- Charles, E. L. (1995). *Greenways for America*. Baltimore: Johns Hopkins University Press.
- Clay, G. R., and Daniel, T. C. (2000). Scenic landscape assessment: the effects of land management jurisdiction on public perception of scenic beauty. *Landsc. Urban Plan* 49, 1–13. doi: 10.1016/S0169-2046(00)00 055-4
- Coltheart, M. (2004). Brain Imaging, Connectionism, and Cognitive Neuropsychology. Cogn. Neuropsychol. 21, 21–25. doi: 10.1080/ 02643290342000159
- Da-wei, X. (2014). Experts and public aesthetic differences based on the SD-SBE method. *Chin. Landsc. Arch.* 30, 52–56.
- Fitzhugh Eugene, C., Bassett David, R. Jr., and Evans Mary, F. (2010). Urban Trails and Physical Activity A Natural Experiment. Am. J. Prev. Med. 39, 259–262. doi: 10.1016/j.amepre.2010.05.010
- Flores, A., Pickett, S. T. A., and Zipperer, W. C. (1998). Adopting a modern ecological view of the metropolitan landscape: the case of a greenspace system for the New York City region. *Landsc. Urban Plan.* 39, 295–308. doi: 10.1016/ S0169-2046(97)00084-4
- Frank, L. D., Hong, A., and Ngo, V. D. (2019). Causal assessment of urban greenway retrofit: a longitudinal study on physical activity and sedentary behavior. *Prev. Med.* 123, 109–116.
- Gan, Y., Luo, T., Breitung, W., Kang, J., and Zhang, T. (2014). Multi-sensory landscape assessment: the contribution of acoustic perception to landscape assessment. J. Acoust. Soc. Am. 136:3200. doi: 10.1121/1.4898424
- Gao, T., Liang, H., Chen, Y., and Qiu, L. (2019). Comparisons of Landscape Preferences through Three Different Perceptual Approaches. *Int. J. Environ. Res. Publ. Health*, 16:4754. doi: 10.3390/ijerph16234754

ACKNOWLEDGMENTS

Thank to the Wuhan Municipal Garden Bureau, Wuhan Planning and Design Research Institute, Wuhan Municipal Government Institute for their participation in greenway planning and construction, and for their management of the leadership and expert opinion based on previous results to optimize the research methods. We are grateful for the data collection assistance provided by the students of Class 1701 of the School of Architecture and Urban Planning of Huazhong University of Science and Technology.

- Gebru, T., Krause, J., and Wang, Y. (2017). Using deep learning and Google Street View to estimate the demographic makeup of neighborhoods across the United States. *Proc. Natl. Acad. Sci. U. S. A.* 114, 13108–13113. doi: 10.1073/ pnas.1700035114
- Genoveva, V. T. (1995). An experiment in greenway analysis and assessment: the Danube River. *Landsc. Urban Plan.*, 33, 283–294. doi: 10.1016/0169-2046(94) 02023-9
- Gifford, R. (1987). Environment Psychology, Principles and Practices. Boston: Allyn and Bacon
- Gobster Paul, H. (1999). An ecological aesthetic for forest landscape management. Landsc. J. 18, 54–64.
- Gogel, W. C. (1962). The visual perception of size and distance. USA: Civil Aeromedical Research Institute (U.S.), 62, 1–19.
- Guang-si, L. (2006). Evolution and Distinction of the Definition of Landscape(I). Chin. Landsc. Arch. 22, 42–45. doi: 10.3969/j.issn.1000-6664.2006. 06.009
- He, H., Lin, X., and Yu, Y. (2019). Research on greenway riding environment perception assessment based on semantic differential method: the case of the first phase of East Lake Greenway in Wuhan. *New Arch.* 04, 33–37. doi: 10. 12069/j.na.201904033
- Hongxia, Z., and Jingang, L. (2019). Summarization of Design Characteristics of East Lake Greenway Project. Urban Roads Bridg. Flood Control 02, 33–36. doi: 10.16799/j.cnki.csdqyfh.2019.02.008
- Hongyun, Z., Zhanqiang, Z., and Dongsheng, Z. (2019). Influences Of Greenway On The Physical Activities Of Users With Different Proximity Degrees: a Study On Waterfront Greenway In Guangzhou City. *City Plan. Rev.* 43, 75–80. doi: 10.11819/cpr20190811a
- Isola, P., Xiao, J., Torralba, A., and Oliva, A. (2011). What makes an image memorable? in *IEEE Conference on Computer Vision and Pattern Recognition (CVPR)*, China: Chinese Academy of Forestry, 145–152.
- Jian, C. (2017). Study on Landscape Design of the City Waterfront Green Space Bike Lane. Ph.D. thesis, China: Chinese Academy of Forestry.
- Jiang, B., Chang, C., and Sullivan, W. (2014). A dose of nature: tree cover, stress reduction, and gender differences. *Landsc. Urban Plan.* 132, 26–36. doi: 10. 1016/j.landurbplan.2014.08.005
- Jianshuang, H., and Fei, D. (2010). Progress of Greenways Research in China. *Chin. Landsc. Arch.* 26, 88–93. doi: 10.3969/j.issn.1000-6664.2010.12.024
- Jim, C. Y., and Chen, S. S. (2003). Comprehensive greenspace planning based on landscape ecology principles in compact Nanjing city. *China. Landsc. Urban Plan.* 65, 95–116.
- Jiong-wei, M., Fei-jie, Z., and Sheng-quan, C. (2010). Study of landscape assessment of an urban remnant natural area-theory and application of psychophysical methods. *Chin. Landsc. Arch.* 26, 51–54. doi: 10.3969/j.issn.1000-6664.2010.03. 014
- Junhua, Z. (2004). The Diagnosis Methods in Planning and Design (16)-SD Method. Chin. Landsc. Arch. 10, 57-61.
- Kairan, L. I (2010). The ecological corridor function of the greenway network and its planning principles. *Chin. Landsc. Arch.* 26, 24–27. doi: 10.3969/j.issn.1000-6664.2010.03.007
- Kalivoda, O., Vojar, J., Skøivanová, Z., and Zahradník, D. (2014). Consensus in landscape preference judgments: the effects of landscape visual aesthetic quality

and respondents' characteristics. J. Environ. Manage 137, 36-44. doi: 10.1016/j. jenvman.2014.02.009

- Kaplan, R., and Kaplan, S. (1989). The Experience of Nature: A Psychological Perspective. New York: Cambridge University Press.
- Klix, F. (2001). Über Gestaltpsychologie. Zeitschrift für Psychologie. J. Psychol. 209, 1–16. doi: 10.1026//0044-3409.209.1.1
- Kongjian, Y. (1986). The Assessment Method of Natural Landscape. Chin. Landsc. Arch. 03, 38–40.
- Lai, H., Zhong, J., and Huang, Y. (2014). "Intelligent processing of computer image recognition application analysis," in 2014 IEEE Workshop on Electronics, (Ottawa: Computer and Applications).
- Lange, E., and Legwaila, I. (2012). Visual landscape research–Overview and outlook. Chin. Landsc. Arch. 28, 5–14. doi: 10.3969/j.issn.1000-6664.2012.03. 002
- Lei, Z. (2014). Research on the Theory of Image in Landscape. Ph.D. thesis, Harbin: Harbin Institute of Technology.

Lengen, C. (2015). The effects of colours, shapes and boundaries of landscapes on perception, emotion and mentalising processes promoting health and wellbeing. *Health Place.* 35, 166–177. doi: 10.1016/j.healthplace.2015.05.016

- Liang, W., Hu, W, and Tan, T. (2002). A Review of Visual Analysis of Human Motion. J. Comput. 3, 225-237.
- Lindala, P. J, and Hartig, T. (2015). Effects of urban street vegetation on judgments of restoration likelihood. Urban Forest. Urban Green. 14, 200–209. doi: 10.1016/ j.ufug.2015.02.001
- Liu Song, L. I., and Wanchen, C. K. (2020). Environmental Perception Evaluation for Huangpu Riverside Cycling Greenway. J. Chin. Urban Forest. 18, 39–43. doi: 10.12169/zgcsly.2020.03.07.0002
- Liu, J., Lughofer, E., and Zeng, X. (2017). Toward Model Building for Visual Aesthetic Perception. *Comput. Intell. Neurosci.* 2017:1292801. doi: 10.1155/ 2017/1292801
- López-Moliner, J., Jeroen, B. J., and EliBrenner, S. (2004). Components of motion perception revealed: two different after-effects from a single moving object. *Vision Res.* 44, 2545–2549. doi: 10.1016/j.visres.2004.06.002
- Lynch, K. (1960). The Image of the City. Cambridge: MIT Press
- Maas, J., Verheij, R. A., Groenewegen, P. P., de Vries, S., and Spreeuwenberg, P. (2006). Green space, urbanity, and health: how strong is the relation? *J. Epidemiol. Commun. Health* 60, 587–592.
- Mack, A. (1979). Non-Visual Determinants of Perception. *Behav. Brain Sci.* 2, 75–76. doi: 10.1017/S0140525X00060866
- McCormack, G. R., Rock, M., Toohey, A. M. and Hignell, D. (2010). Characteristics of urban parks associated with park use and physical activity: a review of qualitative research. *Health Place* 16, 712–726. doi: 10.1016/j.healthplace.2010. 03.003
- Michael, K., and Stephen, D. (1994). Fields of Vision: landscape Imagery and National Identity in England and the United States. J. Am. Hist. 80:1457. doi: 10.2307/2080645
- Momtaz, H. Z., and Daliri, M. R. (2016). Differences of eye movement pattern in natural and man-made scenes and image categorization with the help of these patterns. J. Integr. Neurosci. 15, 37–54. doi: 10.1142/S0219635216500023
- Moore, G. T. (1987). *Handbook of Environmental Psychology*. New York: John Wiley and Sons.
- Nohl, W. (2001). Sustainable landscape use and aesthetic perception-preliminary reflections on future landscape aesthetics. *Landsc. Urban Plan.* 54, 223–237. doi: 10.1016/S0169-2046(01)00138-4
- O'Leary, J. T., and Lee, G. (2016). "Importance-performance analysis," in *Encyclopedia of Tourism*. eds J. Jafari., H. Xiao, (Cham: Springer). doi: 10.1007/ 978-3-319-01384-8-371
- Pedroli, B., and Pinto-Correia, T. (2006). Landscape What's in it? European Landscape Research at a Turning Point. *Landsc. Ecol.* 21, 313–313.
- Pylyshyn, Z. (1999). Is vision continuous with cognition? The case for cognitive impenetrability of visual perception. *Behav. Brain Sci.* 22, 341–365. doi: 10.1017/ s0140525x99002022
- Ren, X., and Kang, J. (2015). Interactions between landscape elements and tranquility assessment based on eye tracking experiments (L). J. Acoust. Soc. Am. 138, 3019–3022. doi: 10.1121/1.4934955
- Rogers, K. (2011). The Eye: The Physiology of Human Perception. New York: The Rosen Educational Services.

- Sachsenweger, M. (1986). Testing visual perception of three-dimensionally moving objects (dynamic stereoscopy). Doc. Ophthalmol. 64, 379–385. doi: 10.1007/ BF00212060
- Santillán, J. E., and Barraza, J. F. (2019). Distance perception during selfmovement. *Hum. Mov. Sci.* 67:102496. doi: 10.1016/j.humov.2019.102496
- Shao-gang, D. (2011). Theory of imagery in landscape—Explore the method of Chinese contemporary landscape architecture inheriting traditional Yijing (concept) theory. *Chin. Landsc. Arch.* 27, 42–45. doi: 10.3969/j.issn.1000-6664. 2011.01.011
- Shen, Y. (2005). *Key Techniques and Applications of Spatial Visibility Analysis.* Ph. D. thesis, Wuhan: Wuhan University.
- Stobbelaar, D. J., and Pedroli, B. (2011). Perspectives on Landscape Identity: a Conceptual Challenge. *Landsc. Res.* 36, 321–339.
- Taira, M. (2017). Interface Between Brain and Outside. Brain Nerve 69, 339–345. doi: 10.11477/mf.1416200750
- Tayal, O. P. (1972). Visual Processing: general Principles for an Interpretation of Geometric Illusions. J. Gener. Psychol. 86, 93–115.
- Terry, D., and Wither, C. (2001). Scenic beauty: visual landscape quality assessment in the 21st century. *Landsc. Urban Plan.* 54, 267–281. doi: 10.1016/S0169-2046(01)00141-4
- Tsui-Yun, S., and Yann-Jou, L (2007). The relationship between Greenway's function and users' satisfaction in Taichung. J. Taiw. Soc. Horticult. Sci. 53, 251–264.
- Tully Mark, A., Hunter Ruth, F., and McAneney, H. (2013). Physical activity and the rejuvenation of Connswater: protocol for a natural experiment investigating the impact of urban regeneration on public health. *BMC Publ. Health* 13:774. doi: 10.1186/1471-2458-13-774
- Tveit, M. S. (2009). Indicators of visual scale as predictors of landscape preference; a comparison between groups. J. Environ. Manage. 90, 2882–2888. doi: 10.1016/ j.jenvman.2007.12.021
- Tveit, M., Sang, O. A, and Fry, G. (2006). Key concepts in a framework for analysing visual landscape character. *Landsc. Res.* 31, 229–255. doi: 10.1080/ 01426390600783269
- UNHABITAT (2019). UNHABITAT. Available online at: https://unhabitat.org/ pilot-project-launched-for-improved-urban-public-spaces-in-china (accessed September 15, 2019).
- Valerie Gray Hardcastle (2001). Visual perception is not visual awareness. Behav. Brain Sci. 24:985. doi: 10.1017/S0140525X01360119
- Vessel, E. A., Maurer, N., Denker, A. H., and Starr, G. G. (2018). Stronger shared taste for natural aesthetic domains than for artifacts of human culture. *Cognition* 179, 121–131. doi: 10.1016/j.cognition.2018.06.009
- Wagemans, J., Elder, J. H., Kubovy, M., Palmer, S. E., Peterson, M. A., Singh, M., von der Heydt, R., et al. (2012). A century of Gestalt psychology in visual perception: I. Perceptual grouping and figure–ground organization. *Psychol. Bull.* 138, 1172–1217. doi: 10.1037/a0029333
- Wang, B., Wang, B., and He, P. (2006). Aesthetics theory and method of landscape resource assessment. *Chin. J. Appl. Eco.* 17, 1733–1739.
- Wei, D. (2006). Landscape perception: towards landscape semiology. World Arch. 7, 47–50.
- Wuhan Donghu Green Road Operation Management Co., Ltd. (2019). Wuhan Donghu Green Road Operation Management. Available online at: https://www. donghulvdao.com/ (accessed April 15, 2019).
- Xiangyi, Z. (2017). Study on Landscape Visual Quality Evaluation of Wuhan Donghu Based on Eye Movement Analysis. Ph.D. thesis, Greenway: Huazhong University of Science and Technology.
- Xiao, D. (2019). Artistic creativity is committed to urban public spacetaking Wuhan Donghu Greenway Phase II Project as an example. *Art Sci. Technol.* 32, 221–223. doi: 10.3969/j.issn.1004-9436.2019. 04.170
- Xinhua News Agency (2019). *Wang Youling, Ma Jian.* Available online at: http://www.xinhuanet.com/politics/2019-04/02/c_1210098219.htm (accessed September 15, 2019).
- Xuan, L. (2019).On perceptual perception into landscape image. J. Centr. South Univ. 25, 156–163.
- Yanga, J., Zhao, L., Mcbride, J., and Gong, P. (2009). Can you see green? Assessing the visibility of urban forests in cities. *Landsc. Urban Plan.* 2009, 97–104. doi: 10.1016/j.landurbplan.2008.12.004

- Yuehao, C., Peifeng, Y., and Ying, L. (2019). The Innovation of City Image Cognitive Method Based on Deep Learning-A Case Study of Chongqing Main District. *Chin. Landsc. Arch.* 35, 90–95. doi: 10.19775/j.cla.2019.12.0090
- Yulian, L., and Zhengfan, H. (2001). Environmental Psychology. Beijing: Construction Industry Press
- Zhang, H., Houpt, J. W., and Harel, A. (2019). Establishing reference scales for scene naturalness and openness: Naturalness and openness scales. *Behav. Res. Methods* 51, 1179–1186. doi: 10.3758/s13428-018-1053-4

Zhi, C. (1935). Introduction to Gardening. Beijing: The Commercial Press

Zhou, B., Liu, L., and Oliva, A. (2014). Recognizing City Identity via Attribute Analysis of Geo-tagged Images[C]. *Europ. Conf. Comput. Vis.* 2014, 519–534. **Conflict of Interest:** The authors declare that the research was conducted in the absence of any commercial or financial relationships that could be construed as a potential conflict of interest.

Copyright © 2021 He, Li, Lin and Yu. This is an open-access article distributed under the terms of the Creative Commons Attribution License (CC BY). The use, distribution or reproduction in other forums is permitted, provided the original author(s) and the copyright owner(s) are credited and that the original publication in this journal is cited, in accordance with accepted academic practice. No use, distribution or reproduction is permitted which does not comply with these terms.